Broad Development Parameters of the Indicative Development Proposal in Respect of Application No. Y/YL-LFS/14 關乎申請編號 Y/YL-LFS/14 而只作指示用途的擬議發展計劃的概括發展規範

Revised broad development parameters in view of the further information received on 2.2.2024 因應於 2024 年 2 月 2 日接獲的進一步資料而修訂的概括發展規範

Application No. 申請編號	Y/YL-LFS/14			
Location/address 位置/地址	Decation/address Lots 3 S.A ss.1, 3 S.B, 4, 5 S.A RP, 9, 10 RP, 12 S.A, 12 RP, 13, 14 S.A ss.1 S.			
Site area 地盤面積	About 約 20,455 sq. m 平方米 (Includes Government Land of about 包括政府土地 約 4,594 sq. m 平方米)			
Plan 圖則	Section 12A application 第 12A 條申請 Draft Lau Fau Shan & Tsim Bei Tsui Outline Zoning Plan No. S/YL-LFS/10 流浮山及尖鼻咀分區計劃大綱草圖編號 S/YL-LFS/10 Further information received 接獲進一步資料 Approved Lau Fau Shan & Tsim Bei Tsui Outline Zoning Plan No. S/YL-LFS/11 流浮山及尖鼻咀分區計劃大綱核准圖編號 S/YL-LFS/11			
Zoning 地帶				
	Further information received 接獲進一步資料 "Residential (Group C)" and "Residential (Group D)" 「住宅(丙類)」及「住宅(丁類)」			

Proposed Amendment(s) 擬議修訂	To rezone the application site from "Residential (Group C)" and "Residential (Group D)" to "Residential (Group B)" 把申請地點由「住宅(丙類)」及「住宅(丁類)」地帶改劃為「住宅(乙類)」地帶					
Gross floor area and/or plot ratio		sq. m 平方米	Plot ratio 地積比率			
總樓面面積及/ 或地積比率	Domestic 住用	About 約 61,365	Not more than 不多於 3			
	Non-domestic 非住用	About 約 1,166	About 約 0.057			
No. of block 幢數	Domestic 住用	13				
	Non-domestic 非住用	-				
	Composite 綜合用途	1				
Building	Domestic	-	m米			
height/No. of storeys	住用	Not more than 不多於 90	mPD 米(主水平基準上)			
建築物高度/ 層數		3 - 25	Storey(s) 層			
		2	Exclude 不包括 Basement 地庫			
	Non-domestic	-	m米			
	非住用	-	mPD 米(主水平基準上)			
		-	Storey(s) 層			
	Composite 綜合用途	-	m米			
	添口用处	Not more than 不多於 90	mPD 米(主水平基準上)			
		24	Storey(s) 層			
		2	Exclude 不包括 Basement 地庫			
Site coverage 上蓋面積		-				
No. of units 單位數目		1,246 Flats 住宅單位				
Open space	Private 私人	Not less than 不少於 3,489	sq. m平方米			
休憩用地	Public 公眾	-	sq. m平方米			

No. of parking	Total no. of vehicle spaces 停車位總數	595
spaces and loading		
/ unloading spaces	Private Car Parking Spaces 私家車車位	417
停車位及上落客	Motorcycle Parking Spaces 電單車車位	13
貨車位數目	Bicycle Parking Spaces 單車停泊位	165
	Total no. of vehicle loading/unloading bays/lay-bys	7
	上落客貨車位/停車處總數	
	Heavy Goods Vehicle Spaces 重型貨車車位	5
	Lay-by 停車處	2

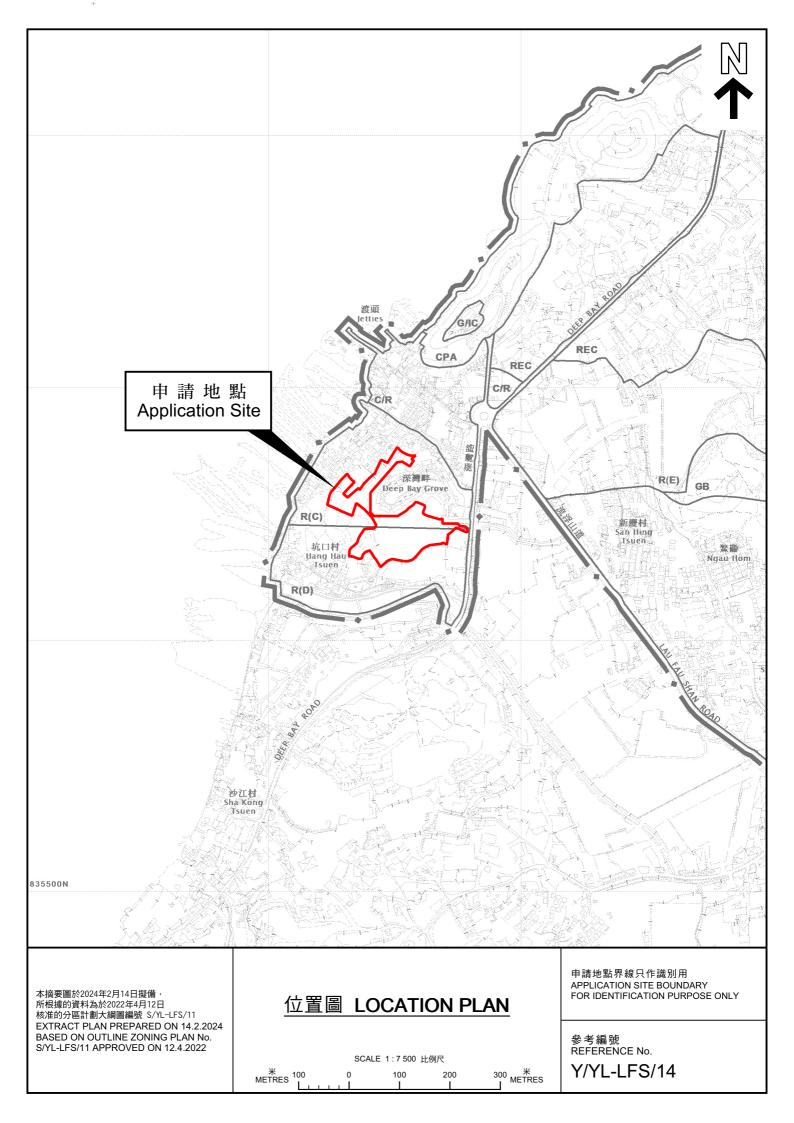
^{*} 有關資料是為方便市民大眾參考而提供。對於所載資料在使用上的問題及文義上的歧異,城市規劃委員會概不負責。若有任何疑問,應查閱申請人提交的文件。

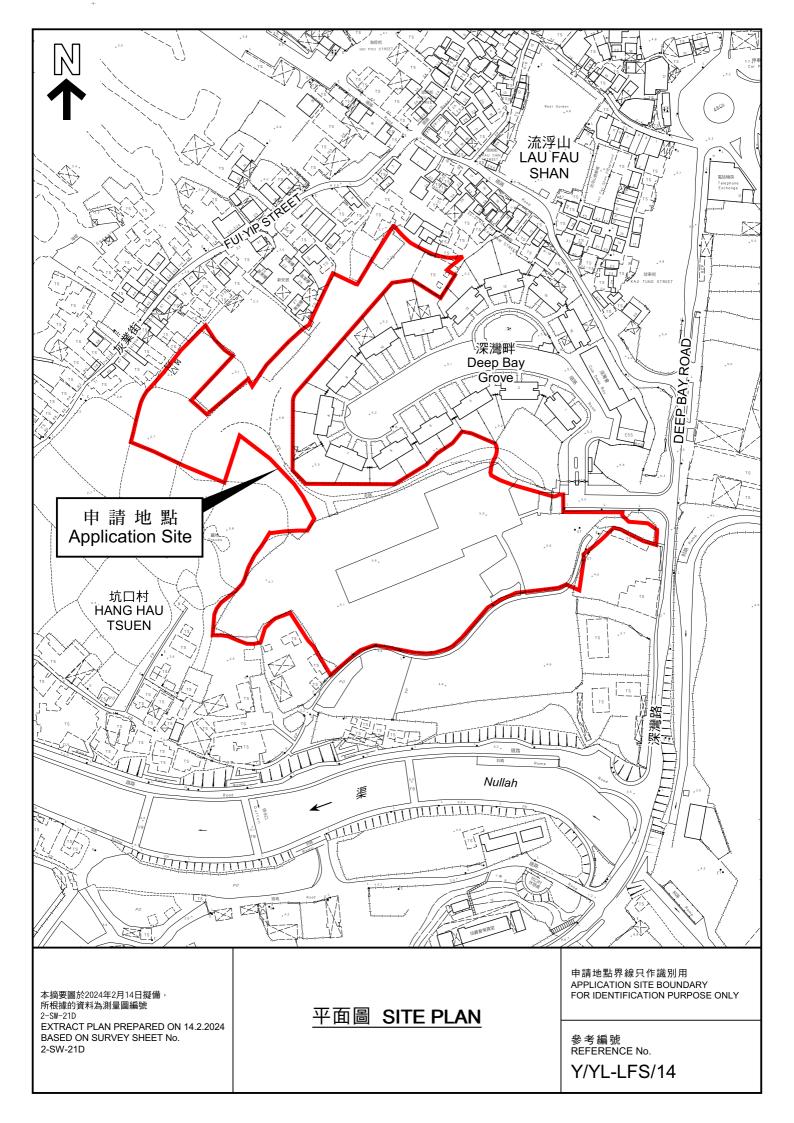
The information is provided for easy reference of the general public. Under no circumstances will the Town Planning Board accept any liabilities for the use of the information nor any inaccuracies or discrepancies of the information provided. In case of doubt, reference should always be made to the submission of the applicant.

Submitted Plans, Drawings and Documents 提交的圖則、繪圖及文件	<u>Chinese</u> 中文	English 英文
Plans and Drawings 圖則及繪圖	1 🔨	
Master layout plan(s)/Layout plan(s) 總綱發展藍圖/布局設計圖Block plan(s) 樓字位置圖Floor plan(s) 樓字平面圖Sectional plan(s) 截視圖Elevation(s) 立視圖Photomontage(s) showing the proposed development 顯示擬議發展的合成照片Master landscape plan(s)/Landscape plan(s) 園境設計總圖/園境設計圖Others (please specify) 其他(請註明)		
Reports 報告書 Planning Statement / Justifications 規劃綱領 / 理據 Environmental assessment (noise, air and/or water pollutions) 環境評估(噪音、空氣及/或水的污染)		
Traffic impact assessment (on vehicles) 就車輛的交通影響評估 Traffic impact assessment (on pedestrians) 就行人的交通影響評估 Visual impact assessment 視覺影響評估 Landscape impact assessment 景觀影響評估 Tree Survey 樹木調查 Geotechnical impact assessment 土力影響評估 Drainage impact assessment 排水影響評估 Sewerage impact assessment 排水影響評估 Risk Assessment 風險評估 Others (please specify) 其他(請註明) Revised Traffic Sensitivity Analysis and Mitigation Measures 修訂後的交通敏感度		
測試及緩解措施 Note: May insert more than one 「✔」. 註:可在多於一個方格內加上「✔」號		

Note: The information in the Gist of Application above is provided by the applicant for easy reference of the general public. Under no circumstances will the Town Planning Board accept any liabilities for the use of the information nor any inaccuracies or discrepancies of the information provided. In case of doubt, reference should always be made to the submission of the applicant.

註: 上述申請摘要的資料是由申請人提供以方便市民大眾參考。對於所載資料在使用上的問題及文義上的歧異,城市規劃委員會概不負責。若有任何疑問,應查閱申請人提交的文件。





申請編號 Application No.: Y/YL-LFS/14 備註 Remarks

申請人提交進一步資料,以回應運輸署的意見,並附上修訂後的交通敏感度測試及緩解措施。

The applicant submitted Further Information in response to comments of Transport Department, and enclosed revised traffic sensitivity analysis and mitigation measures.

有關資料是為方便市民大眾參考而提供。對於所載資料在使用上的問題及文義上的歧異,城市規劃委員會概不負責。若有任何疑問,應查閱申請人提交的文件。The information is provided for easy reference of the general public. Under no circumstances will the Town Planning Board accept any liabilities for the use of the information nor any inaccuracies or discrepancies of the information provided. In case of doubt, reference should always be made to the submission of the applicant.

Your ref Our ref TPB/Y/YL-LFS/14 283826/01/MYNL/TKML/05224

ARUP

By Hand and Email (tpbpd@pland.gov.hk)

The Secretary
Town Planning Board
15/F, North Point Government Offices
333 Java Road
North Point
Hong Kong

Level 5 Festival Walk
80 Tat Chee Avenue
Kowloon Tong
Kowloon
Hong Kong

t+852 2528 3031
d+852 2268 3612
f+852 2779 8428
natalie.leung@arup.com

www.arup.com

2 February 2024

Dear Sir/Madam,

Application for Amendment of Plan Under Section 12A of the Town Planning Ordinance (Cap.131) for Proposed Residential Development and Social Welfare Facility (Child Care Centre) at Various Lots in D.D. 128 and D.D. 129, and Adjoining Government Land, Lau Fau Shan, Yuen Long, New Territories (Planning Application No. Y/YL-LFS/14)

Submission of Further Information

We refer to the comments from Transport Department on the captioned S12A Planning Application received on 27 December 2023.

We are pleased to submit our Response to Comment table (Attachment A) and Revised Traffic Review Report (Appendix A) with a revised junction improvement scheme proposed to accommodate the anticipated traffic flows at the design year for your kind consideration.

We sincerely seek favourable consideration from the Town Planning Board to approve the captioned S12A Planning Application.

Should you have any queries, please contact the undersigned or our Mr Mark Lim at 2268 3887.

Yours faithfully

Natalie LEUNG Chief Urban Planner

onier Groun's lanner

Encl.

- 70 copies of Response to Comment Table (Attachment A) and Revised Traffic Review Report (Appendix A)

СС

Client

- Tuen Mun and Yuen Long West District Planning Office - Mr WONG Pok Shaan, Keith (kpswong@pland.gov.hk)

Attachment A

Application for Amendment of Plan Under Section 12A of the Town Planning Ordinance (Cap.131) for Proposed Residential Development and Social Welfare Facility (Child Care Centre) at Various Lots in D.D. 128 and D.D. 129, and Adjoining Government Land, Lau Fau Shan, Yuen Long, New Territories (Planning Application No. Y/YL-LFS/14)

Responses to Comments

Comments from Related Departments		Page No.
1.	Transport Department, dated 27 December 2023	2

Application for Amendment of Plan Under Section 12A of the Town Planning Ordinance (Cap.131) for Proposed Residential Development and Social Welfare Facility (Child Care Centre) at Various Lots in D.D. 128 and D.D. 129, and Adjoining Government Land, Lau Fau Shan, Yuen Long, New Territories (Planning Application No. Y/YL-LFS/14)

Responses to Comments

COMMENTS FROM RELATED DEPARTMENTS

No.	Comments	Responses
1.	Transport Department, dated 27 December 2023	
	I refer to your MUR	
	2. The applicant shall review the road layout in Drawing No. 3.2 which is deviated from the road gazette plan of Tin Wah Road housing project in November 2022. For example, the pedestrian crossing across Tin Ying Road shall be straight crossing instead of stagger crossing.	Noted. The Drawing No. 3.2 has been updated according to the road gazette plan in the Revised Traffic Review Report (Appendix A). Correspondingly, the junction operational performance of the planned junction Tin Wah Road/Tin Ying Road has been revised in Section 3.1 of Appendix A .
	3. It is noted that the applicant proposed additional junction improvement works as shown in Drawing No. 3.4. However, the weaving length from Tin Wah Road westbound to Tin Ying Road southbound would be reduced under the proposed scheme. "Give-way" at Tin Wah Road westbound is very close to the junction. Motorist from Tin Wah Road westbound pending left turn to Tin Ying Road southbound may be unable to observe the vehicles turning from Tin Wah Road eastbound. This is undesirable from traffic engineering point of view and might lead to potential road safety problem. Please demonstrate that the proposed arrangement could provide sufficient sight distance and could cater for 890 pcu/hr left turn vehicles from Tin Wah Road westbound to Tin Ying Road southbound.	Noted. The proposed improvement scheme at junction Tin Wah Road/ Tin Ying Road (J3) has been reviewed and revised accordingly in Drawing No. 3.4 of Appendix A . The revised junction assessment results in Section 3.3 of Appendix A demonstrated that the proposed improvement scheme could accommodate the anticipated traffic flows at the design year 2036.

(Last updated on 1 February 2024)

Appendix A

Revised Traffic
Review Report

APPLICATION FOR AMENDMENT OF PLAN UNDER SECTION 12A OF THE TOWN PLANNING ORDINANCE (CAP.131) FOR PROPOSED RESIDENTIAL DEVELOPMENT AND SOCIAL WELFARE FACILITY (CHILD CARE CENTRE) AT VARIOUS LOTS IN D.D. 128 AND D.D. 129, AND ADJOINING GOVERNMENT LAND, LAU FAU SHAN, YUEN LONG, NEW TERRITORIES (PLANNING APPLICATION NO. Y/YL-LFS/14)

TRAFFIC REVIEW







1. INTRODUCTION

1.1 Background

- 1.1.1 The Application site is located at various Lots in D.D.128 and D.D. 129, and adjoining government land, Lau Fau Shan as indicated in **Drawing No. 1.1**. A section 12A application (Planning Application No. Y/YL-LFS/14) has been submitted to the Government to rezone the Application site for the proposed residential development and Social Welfare Facility (Child Care Centre).
- 1.1.2 The tentative completion year of the proposed development is 2030. A traffic impact assessment (TIA) report for the design year of 2033 was submitted to the Government in support of the application. During the application, a proposed temporary transitional housing, being located at the subject rezoning site, was approved by Town Planning Board in 2022 (Application No. A/YL-LFS/425). In this regard, a sensitivity test for another assessment year has been requested by Transport Department (TD) to assess in case there is a later development completion year.
- 1.1.3 In response to TD's request and taking into account of the planned operation period of transitional housing, a sensitivity test for the design year of 2036 was conducted by assuming that the completion year of the proposed development to be in year 2033. This traffic review is to review the traffic impact to the surrounding road network if the completion year of the proposed development is assumed to be in year 2033.

2. TRAFFIC FORECSATING

2.1 Design Year for Sensitivity Test

2.1.1 By assuming that the completion year of the proposed development to be in year 2033, the design year of 2036, three years upon operation of the proposed development, has been adopted for sensitivity test.

2.2 Identified Road Junction and Links

2.2.1 Same as previously submitted TIA report, a total of five junctions/road links, as listed in Table
2.1, have been identified for assessment purposes in accordance with the major ingress/egress routes. The locations of the identified junctions and road links are indicated in Drawing 2.1.

Table 2.1 Identified Key Junctions

Ref. (1)	Key Junction/Road Links	Туре	Drawing No.
Junction			
J1	Lau Fau Shan Road / Deep Bay Road	Roundabout	2.2
J2	Tin Wah Road/Lau Fau Shan Road/Ping Ha Ro	Priority	2.3
J3	Tin Wah Road/Tin Ying Road	Signal	2.4
Road Link		-	
1.1	Deep Bay Road (section between Lau Fau Shan	Single Track	2.1
L1	Roundabout and the subject site)	Access Road	2.1
L2	Lau Fau Shan Road	Single-2	2.1

Remark: (1) Refer to **Drawing 2.1** for locations.



2.3 Forecasting Assumptions

- 2.3.1 According to the Legislative Council Paper No. CB(1)230/19-20(03) "Funding Applications for Hung Shui Kiu/Ha Tsuen New Development Area", the Hung Shui Kiu/Ha Tsuen New Development Area (HSK/HT NDA) will be developed in phases. Phase 1 and Phase 2 developments are scheduled to be completed by 2032 whilst the Phase 3 development is scheduled to be completed in 2037/2038.
- 2.3.2 Phase 1 and Phase 2 developments of HSK/HT NDA would be completed before the design year 2036 and has been considered in this traffic forecast. Nevertheless, taking into consideration that the Phases 1 & 2 developments are not in close proximity to the identified study area, their traffic impact would be limited on the identified study area. Therefore, same as the previously submitted TIA report, the 2036 reference traffic flows were derived by adopting appropriate growth rates onto the observed traffic flows.
- 2.3.3 To derive the 2036 reference traffic flows for sensitivity test, the year 2033 reference flows in the previously submitted TIA report are adopted as basis.

Traffic Growth Rate from 2033 to 2036

2.3.4 For the long-term traffic growth rate from Year 2033 up to 2036, reference has been made to the Hong Kong Resident Population extracted from "Hong Kong Population Projections 2022-2046" published by Census and Statistics Department. The average annual growth from year 2033 to 2036 is illustrated in **Table 2.2.**

Table 2.2 Hong Kong Resident Population for Years 2033-2036

	Year 2033 (ppl)	Year 2036 (ppl)	Growth Rate per annum (2033/2036)
Hong Kong Population	7,903,600	8,022,400	+0.50%

2.3.5 As indicated in **Table 2.2**, the average growth rate of Hong Kong Resident Population is +0.5% p.a. from year 2033 to 2036, which was adopted to project the year 2033 traffic flows up to year 2036 traffic flows.

Adjacent Planned/Committed Developments

2.3.6 The planned/committed developments in the vicinity of the development that are expected to be completed by year 2036 will be included in the traffic forecast. The details of these committed developments and the estimated traffic flows are listed in **Table 2.3** and **Table 2.4** respectively. The locations of planned/committed developments in the vicinity are indicated in **Drawing 2.5**.



Table 2.3 Committed/Approved Developments

Ref. (1)	Committed/Approved Developments	Parameter
		4390 flats with 14580m² retail
1	Proposed Public Housing Development nearby Tin Wah Road	GFA, 2906m ² GIC GFA and
1	Proposed Fabile flousing Development flearby fill Wall Road	proposed ancillary
		facilities/carpark
2	Dunnaged Decidential Development at Tip Chui Mai Area 112	2031 flats with
2	Proposed Residential Development at Tin Shui Wai Area 112	8403m² retail GFA
2	Dranged Residential Development at Tin Shui Wai Area 115	1727 flats with
3	Proposed Residential Development at Tin Shui Wai Area 115	1858m² retail GFA
1	Dranged Residential Development at Tin Shui Wei Area 22	1938 flats with
4	Proposed Residential Development at Tin Shui Wai Area 33	205m² retail GFA

Remark: (1) Locations refer to Drawing No. 2.5.

Table 2.4 Estimated Trips for other Committed/Approved Developments

Def			Trip Generations (pcu/hr)			
Ref.	Committed/Approved Developments	AM Peak		PM Peak		
		Gen	Attr	Gen	Attr	
1	Proposed Public Housing Development nearby Tin Wah Road ⁽²⁾	400	287	232	341	
2	Proposed Residential Development at Tin Shui Wai Area 112 ⁽³⁾	176	124	109	119	
3	Proposed Residential Development at Tin Shui Wai Area 115	128	78	55	71	
4	Proposed Residential Development at Tin Shui Wai Area 33	139	82	56	73	

Remarks:

- (1) Locations refer to Drawing No. 2.5.
- (2) Trip Generations are based on its TIA report under RNTPC Paper No.4/21.
- (3) Included the trips of Public Vehicle Park (90 car parking, 45 coach parking & 9 motorcycle parking).

2.4 Development Traffic Generations

2.4.1 The subject site is proposed to be developed into a residential development of 1,246 unit with average flat size of about 50m² with a 100-place child care center. The traffic generated from the proposed development as derived from the previously submitted TIA would be included for traffic forecasting. The estimated trip generation of the proposed development extracted from TIA report is listed in **Table 2.5**.

Table 2.5 Estimated Trip Generation of Proposed Development

		AM Peak		PM Peak		
		Gen	Attr	Gen	Attr	
	Trip Rates (pcu/hr/flat) ⁽¹⁾	0.0718	0.0425	0.0286	0.037	
Residential	No. of Unit	1246				
	Proposed Development (pcu/hr)	89	53	36	46	
G/IC	Child Care Centre (pcu/hr) (2)	20	20	20	20	
Total		109	73	56	66	

Remarks:

- (1) Trip rates extracted from TPDM mean trip rates for Private Housing R(A) Average Flat Size of 60sqm.
- (2) Nominal Trips.

Application for Amendment of Plan Under Section 12A of The Town Planning Ordinance (Cap.131) for Proposed Residential Development and Social Welfare Facility (Child Care Centre) at Various Lots In D.D. 128 and D.D. 129, and Adjoining Government Land, Lau Fau Shan, Yuen Long, New Territories Traffic Review

CHK50605510

01/02/2024



2.5 Year 2036 Traffic Flows

- 2.5.1 According to the above, the anticipated 2036 peak hour reference traffic flows are obtained by applying the adopted growth rates to the 2033 traffic flows and superimposing the estimated trip generations of the planned developments. The 2036 reference peak-hour traffic flows are shown in **Drawing 2.6**.
- 2.5.2 The estimated development traffic trips as derived in **Table 2.5** are superimposed onto the year 2036 reference traffic flows, to produce the anticipated year 2036 peak hour design traffic flows. The year 2036 design peak-hour traffic flows are shown in **Drawings 2.7**.

3. TRAFFIC IMPACT ASSESSMENT FOR SENSITIVITY TEST

3.1 Junction Assessment

3.1.1 To investigate the traffic impact of the proposed development on the surrounding road network at the design year 2036, operational performance of the identified key local junctions and critical links have been assessed for both reference and design scenarios.

Government's Planned Junction Improvement Work at Tin Wah Road/Lau Fau Shan Road/Ping Ha Road (J2) and Road Widening Works at Tin Wah Road

3.1.2 The Government gazetted on 18 November 2022 the road works for PWP Item No. B847CL Site Formation and Infrastructure works for Public Housing Development at Tin Wah Road, Lau Fau Shan. Under the Gazette Plan, the existing priority junction at Tin Wan Road/Lau Fau Shan Road/Ping Ha Road (J2) will be converted to a roundabout, and a section of Tin Wah Road between Tin Ying Road and Lau Fau Shan Road will be widened to a dual 2-lane road. The possible planned layout for junction and road improvement works are shown in **Drawing No. 3.1** and **Drawing No. 3.2** respectively. The works are scheduled to commence in March 2024 and will take about 46 months to complete. The planned schematic improvement layouts were adopted for assessment.

Junction Operation Performance

3.1.3 Based on the existing/planned layouts, the junction assessment results for the 2036 reference and design scenarios are summarized in **Table 3.1**. The junction calculation sheets are attached in **Annex A**.

Table 3.1 Year 2036 Junction Operational Performance

		Туре	RC/RFC (2)			
Ref.	Junction		Reference Case		Design Case	
			AM	PM	AM	PM
			Peak	Peak	Peak	Peak
J1	Lau Fau Shan Road / Deep Bay Road	Roundabout	0.40	0.34	0.49	0.46
J2	Planned Junction of Tin Wah Road/Lau	Roundabout ⁽²⁾	0.72	0.81	0.76	0.84
JZ	Fau Shan Road/Ping Ha Road ⁽²⁾		0.72	0.61	0.76	0.64
J3	Planned Junction of Tin Wah Road/Tin	Signal	-14%	-2%	-17%	-4%
33	Ying Road ⁽³⁾		1470	270	1770	470

Remarks:(1) Refer to **Drawing 2.1** for junction locations.

- (2) Based on the planned junction improvement works on Drawing No. 3.1.
- (3) Based on the planned road improvement works on Drawing No. 3.2.
- (4) RC = reserved capacity for signal junction, RFC = ratio-of-flow to capacity for roundabout junction.

Application for Amendment of Plan Under Section 12A of The Town Planning Ordinance (Cap.131) for Proposed Residential Development and Social Welfare Facility (Child Care Centre) at Various Lots In D.D. 128 and D.D. 129, and Adjoining Government Land, Lau Fau Shan, Yuen Long, New Territories

CHK50605510



3.1.4 The assessment results in **Table 3.1** revealed that among the identified key junctions, the planned junction Tin Wah Road/Tin Ying Road (J3) would be operated with over-capacity under both reference and design cases. That is, the planned junction would be operated with over-capacity even without the proposed development.

3.2 Road Link Assessment

3.2.1 Apart from junction capacity assessment, the road link operation performance was also undertaken for both reference and design scenarios.

PWP Item No. 6878th (Part)- Government's Planned Upgrading Works at Deep Bay Road

3.2.2 The Government gazetted on 10 December 2021 the widening works at a section of Deep Bay between Lau Fau Shan Roundabout and Nim Wan Road from a single track access road to a single two-lane carriageway to serve the traffic demand in the area. Under the Gazette Plan, a section of Deep Bay Road abutting the subject site will be widened to around 7m with footpath as illustrated in **Drawing No. 3.3**. The road widening works is anticipated to be completed in phases by around 2029 according to the LegCo Paper (No. CB(1)177/2022(05)). This road layout was adopted for assessment.

Link Operational Performance

3.2.3 Based on the existing/planned layouts with traffic forecast, the results of the assessment are summarized in **Table 3.2.**

				• F			• • • • • • • • • • • • • • • • • • • •			
				Referer	ice Case)	Design Case			
Ref.	Road Link	Capacity (veh/hr)	Two-way Traffic Flows (veh/hr)		Volume to Capacity Ratio (V/C)		Two-way Traffic Flows (veh/hr)		Volume to Capacity Ratio (V/C)	
			AM Peak	PM Peak	AM Peak	PM Peak	AM Peak	PM Peak	AM Peak	PM Peak
L1	Upgraded Deep Bay Road ⁽²⁾	1400(3)	205	320	0.15	0.23	375	435	0.27	0.31
12	Lau Fau Shan Road	1400 ⁽³⁾	390	525	0.28	0.38	565	640	0.40	0.46

Table 3.2 Year 2036 Road Link Operational Performance

Remarks:(1) Refer to **Drawing 2.1** for locations.

- (2) Based on the planned road layout as shown in Drawing No. 3.3.
- (3) According to TPDM Volume 2 Section.2.4.1, road capacity of single 2-lane carriageway with the road width of 6.75m, the peak hourly flow of 1400 veh/hr for both directions under district distributor.
- 3.2.4 The assessment result in **Table 3.2** revealed that all the identified key road links will operate with ample capacity under both reference and design cases.

Application for Amendment of Plan Under Section 12A of The Town Planning Ordinance (Cap.131) for Proposed Residential Development and Social Welfare Facility (Child Care Centre) at Various Lots In D.D. 128 and D.D. 129, and Adjoining Government Land, Lau Fau Shan, Yuen Long, New Territories Traffic Review

CHK50605510



3.3 Improvement Proposal

Proposed Junction Improvement at Tin Wah Road/Tin Ying Road (J3)

- 3.3.1 To resolve the foreseeable traffic problems, a local junction improvement measure has been proposed for the planned junction Tin Wah Road/Tin Ying Road (J3). It is proposed to install a channelishing island at Tin Wah Road eastbound to separate the split the straight and left-turn movement and modify the road marking at Tin Ying Road northbound. Detail of junction improvement scheme is shown in **Drawing No. 3.4**.
- **3.3.2** The operational performance of the junction of Tin Wah Road/Tin Ying Road (J3) was reassessed based on the proposed improvement scheme. The result is summarized in **Table 3.3.**

Table 3.3 Year 2036 Junction Operational Performance with Proposed Improvement Scheme

Ref.	lunchion	Туре	Reserve	Capacity
Kei.	Junction		AM Peak	PM Peak
J3	Tin Wah Road/Tin Ying Road ⁽¹⁾	Signal	11%	28%

Remarks: (1) Based on the proposed junction improvement works on **Drawing 3.4**.

3.3.3 The junction assessment results shown in **Table 3.3** indicates that the proposed improvement scheme at junction Tin Wah Road/Tin Ying Road (J3) could accommodate the anticipated traffic flows at the design year 2036.

4. **CONCLUSION**

4.1 Summary

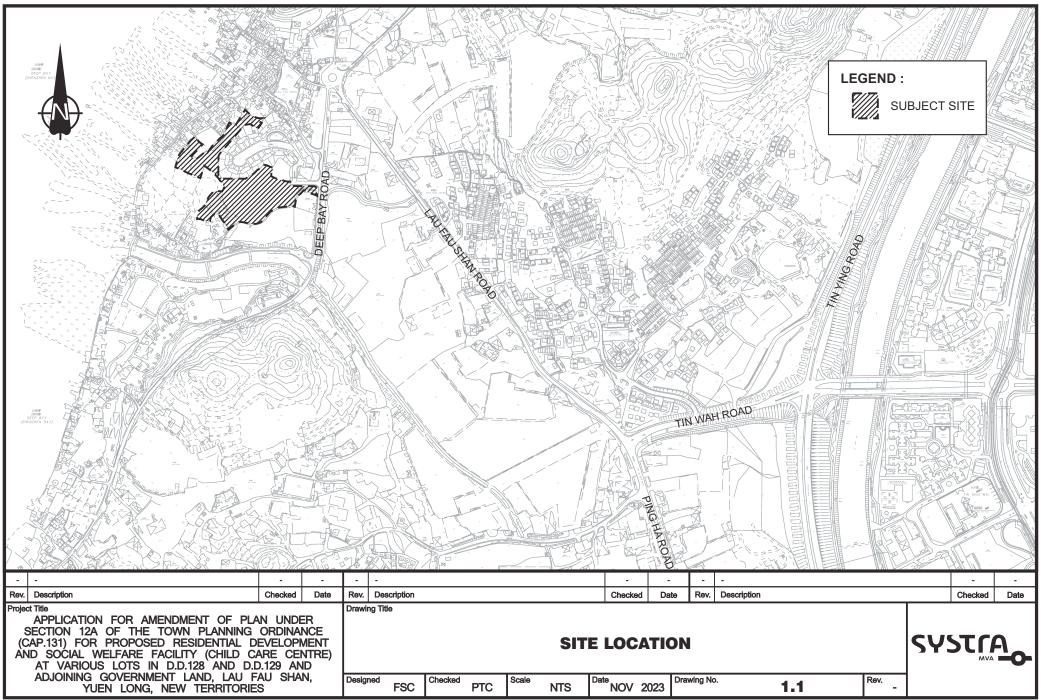
- 4.1.1 The Application site is located at various Lots in D.D.128 and D.D. 129, and adjoining government land, Lau Fau Shan as indicated in **Drawing No. 1.1**. A section 12A application (Planning Application No. Y/YL-LFS/14) has been submitted to the Government to rezone the Application site for the proposed residential development and Social Welfare Facility (Child Care Centre).
- 4.1.2 The tentative completion year of the proposed development is 2030. A traffic impact assessment (TIA) report for the design year of 2033 was submitted to the Government in support of the application. During the application, a proposed temporary transitional housing, being located at the subject rezoning site, was approved by Town Planning Board in 2022 (Application No. A/YL-LFS/425). In this regard, a sensitivity test for another assessment year has been requested by Transport Department (TD) to assess in case there is a later development completion year. In response to TD's request and taking into account of the planned operation period of transitional housing, a sensitivity test for the design year of 2036 was conducted by assuming that the completion year of the proposed development to be in year 2033.
- 4.1.3 The Government gazetted on 10 December 2021 the widening works at a section of Deep Bay between Lau Fau Shan Roundabout and Nim Wan Road from a single track access road to a single two-lane carriageway to serve the traffic demand in the area. Under the Gazette Plan, a section of Deep Bay Road abutting the subject site will be widened to around 7m with footpath as illustrated in **Drawing No. 3.3**. The road widening works is anticipated to be completed in phases by around 2029 according to the LegCo Paper. This planned road layout was adopted for assessment.

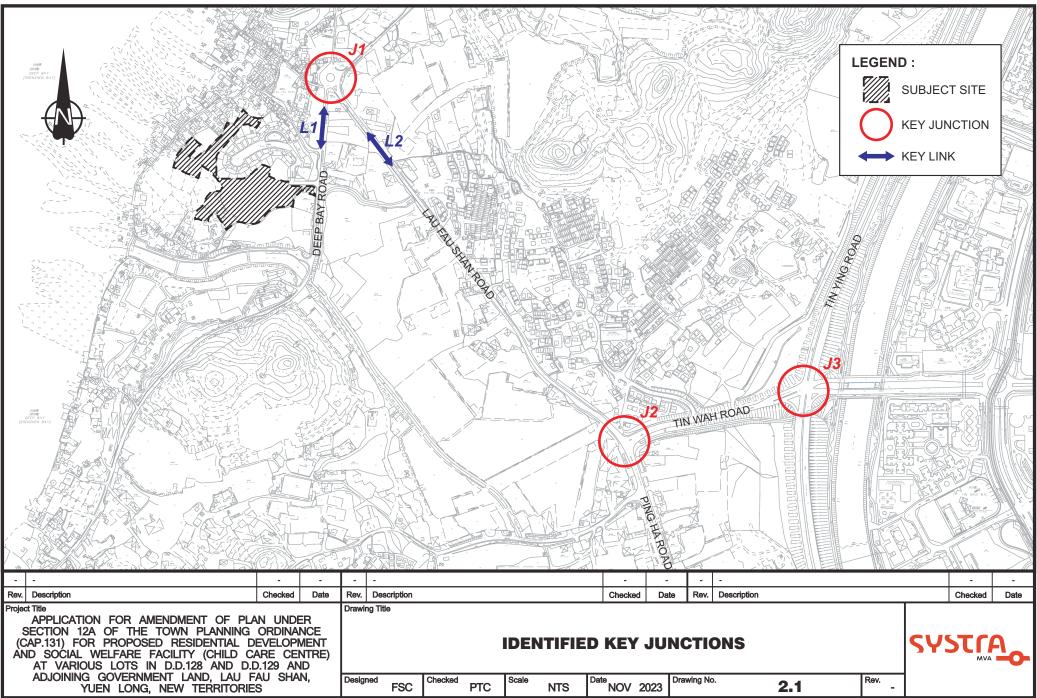


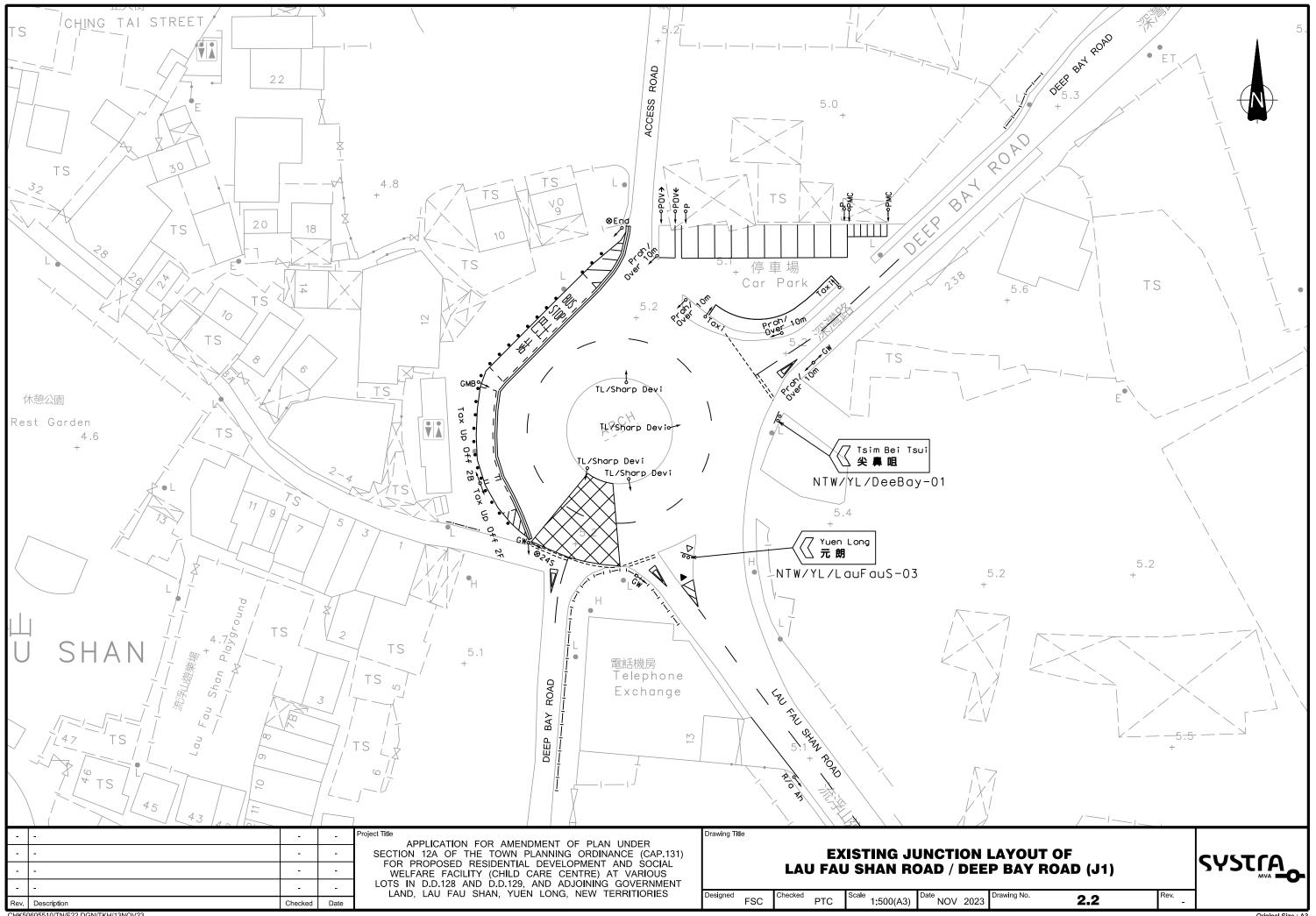
- 4.1.4 Peak-hour traffic forecast for year 2036 were generated based on the same methodology in the previously submitted TIA report. Operational performance of the identified local junctions and road links have been assessed based on the anticipated year 2036 traffic flows and the existing/planned layouts. The assessment results revealed that all identified key junctions and road links will operate with ample capacity, except the planned junction Tin Wah Road/Tin Ying Road (J3).
- 4.1.5 To resolve the foreseeable traffic problems, a local junction improvement measure has been proposed for the planned junction Tin Wah Road/Tin Ying Road (J3). According to the junction assessment result, the proposed improvement scheme at junction Tin Wah Road/Tin Ying Road (J3) could accommodate the anticipated traffic flows at the design year 2036.

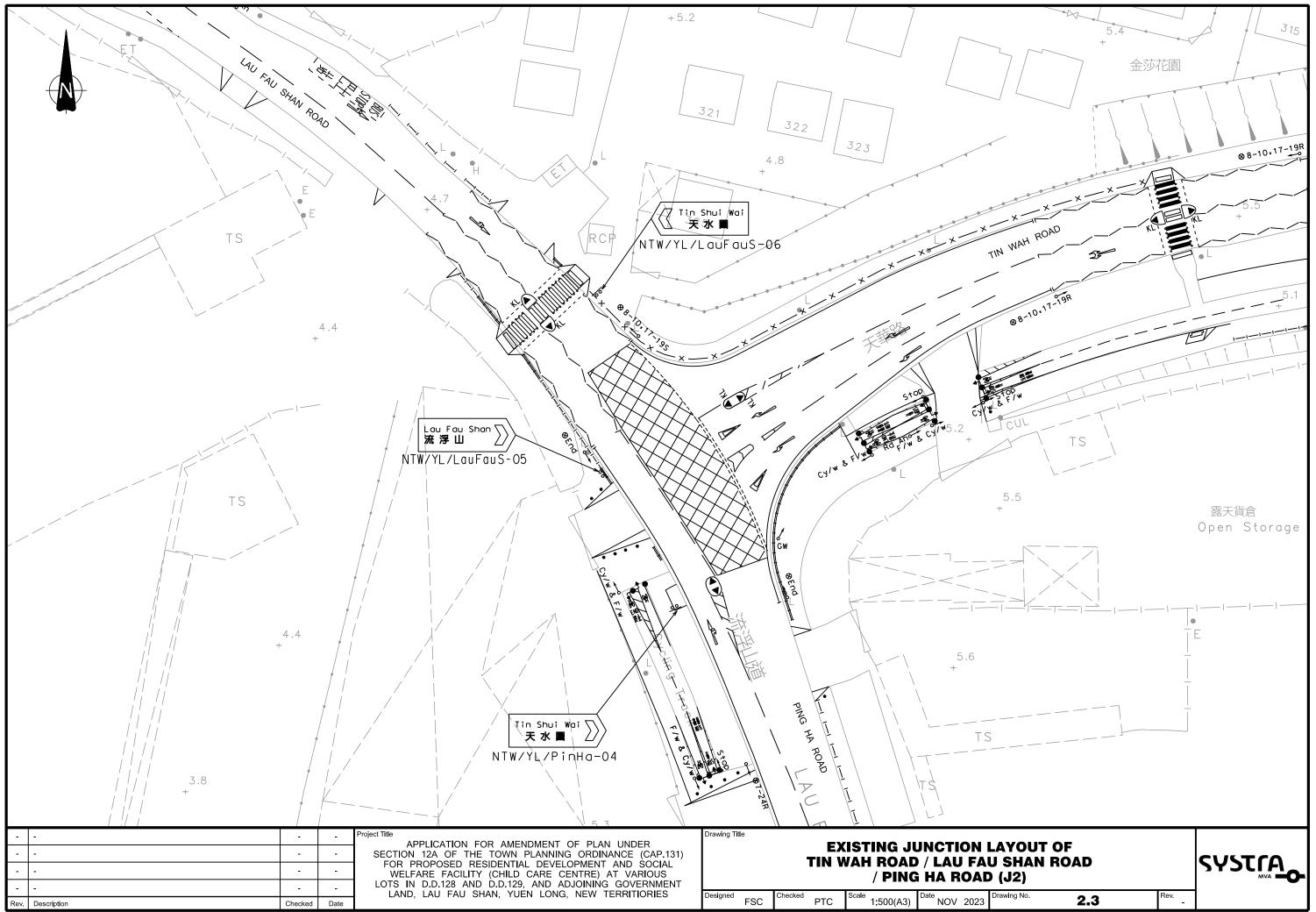
4.2 Conclusion

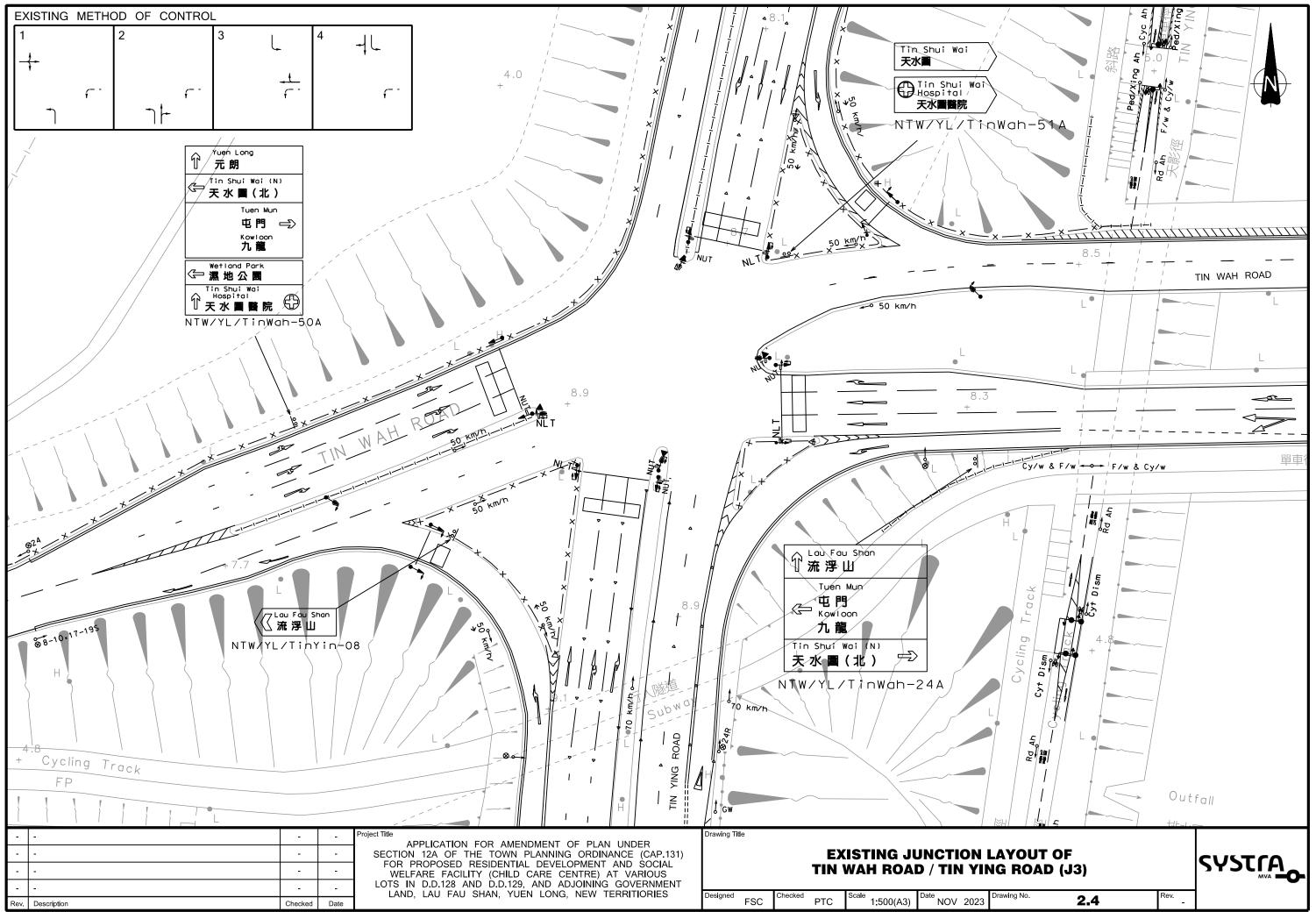
4.2.1 In conclusion, the result of the sensitivity test has demonstrated that even if the project completion year is postponed to 2033, the development traffic generation by the subject site can still be absorbed by the nearby road network and would not cause any adverse traffic impact (with the proposed local junction improvement).

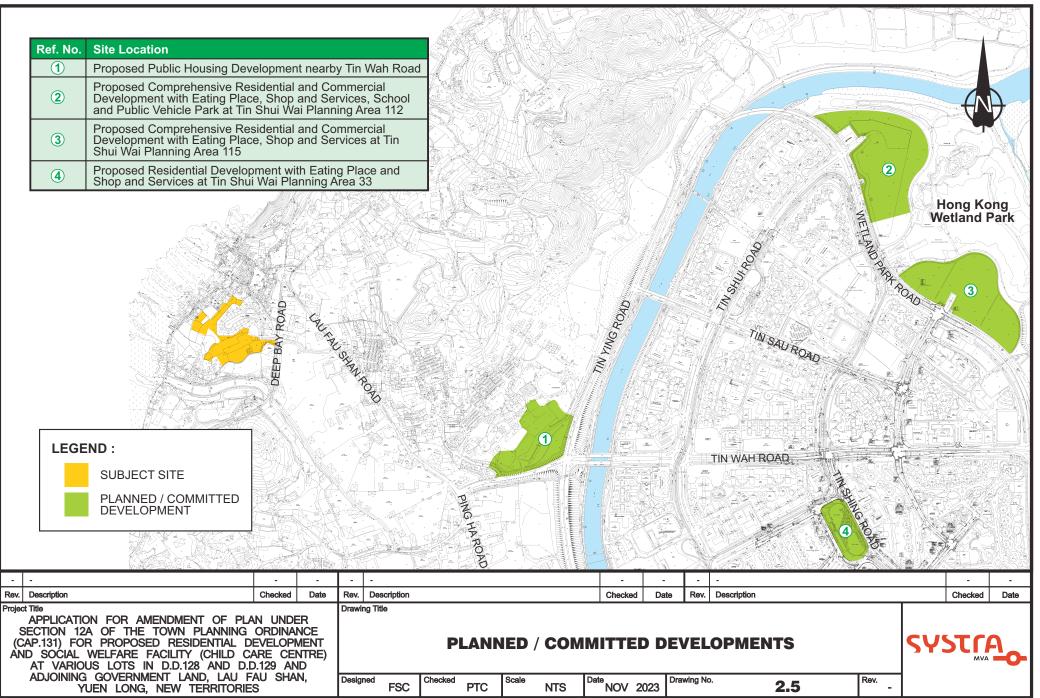


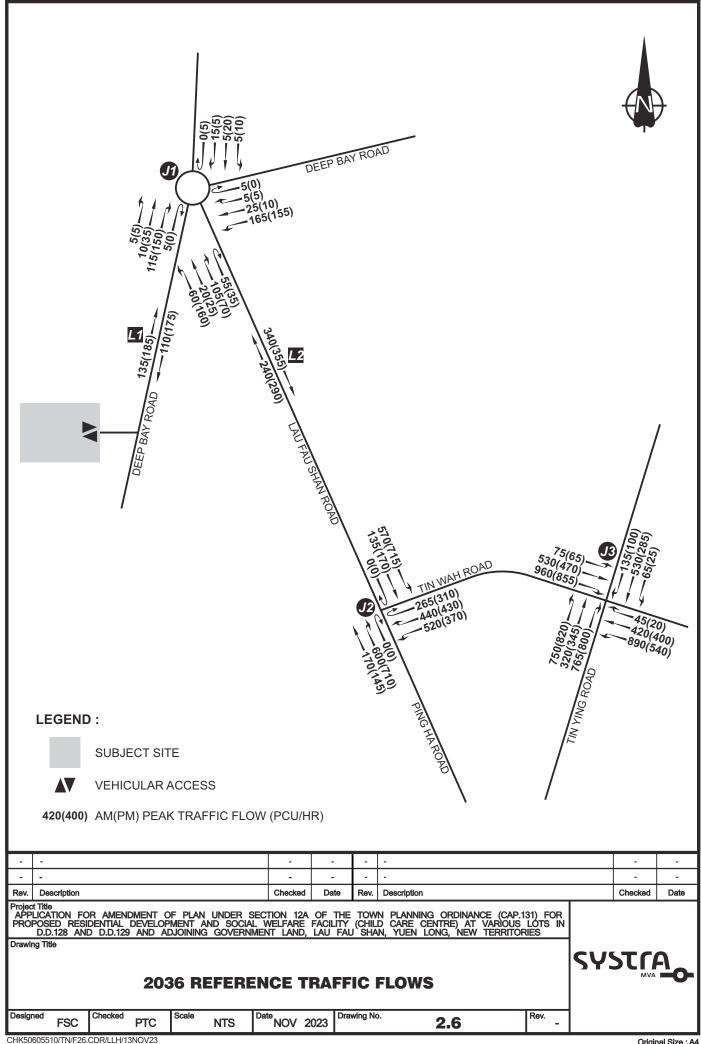


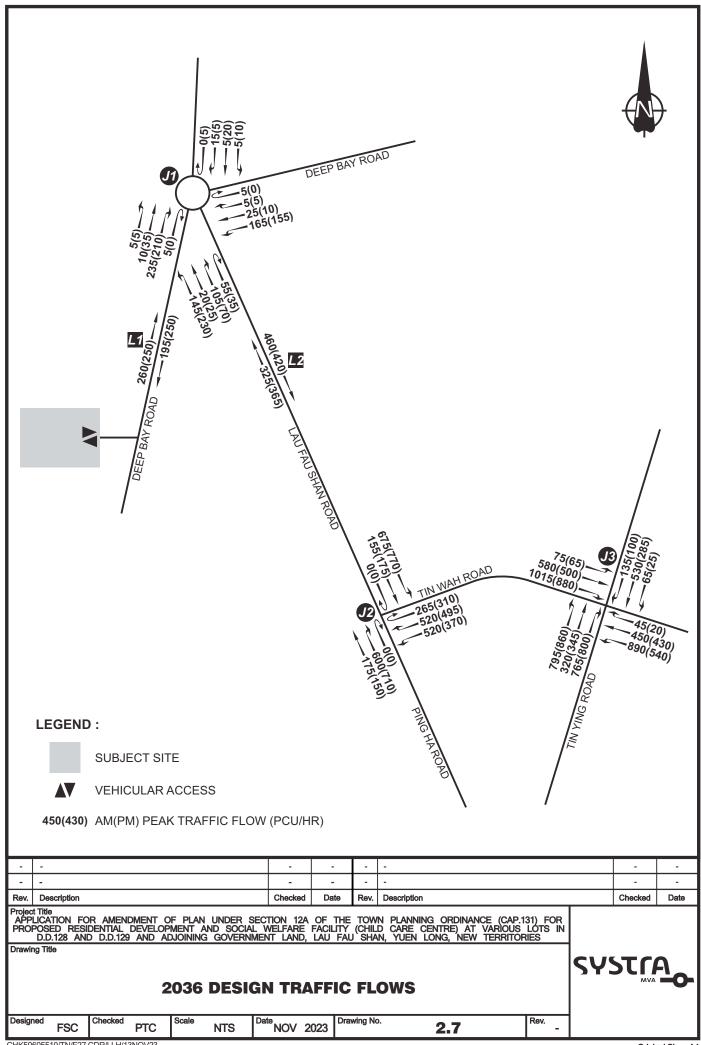


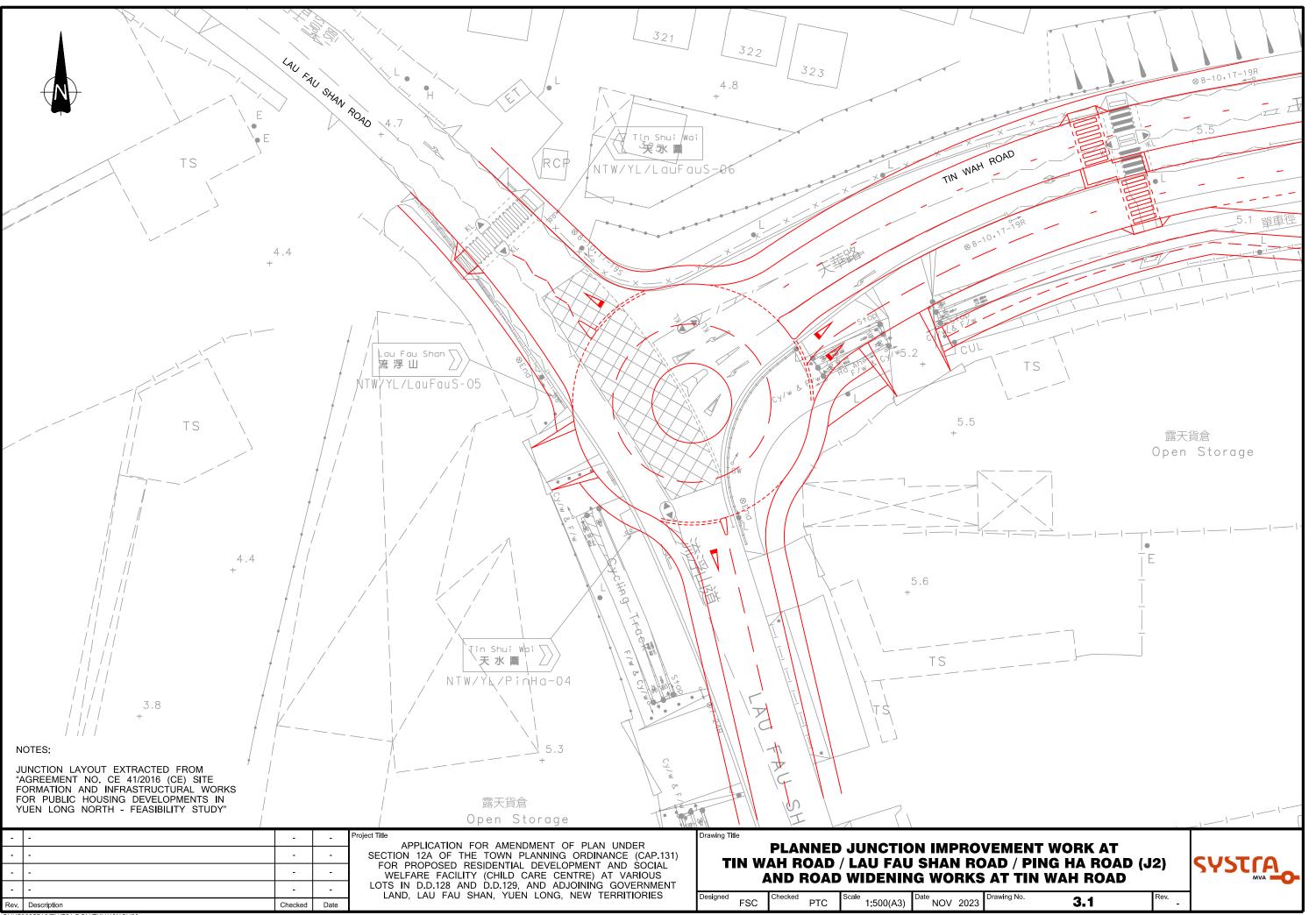


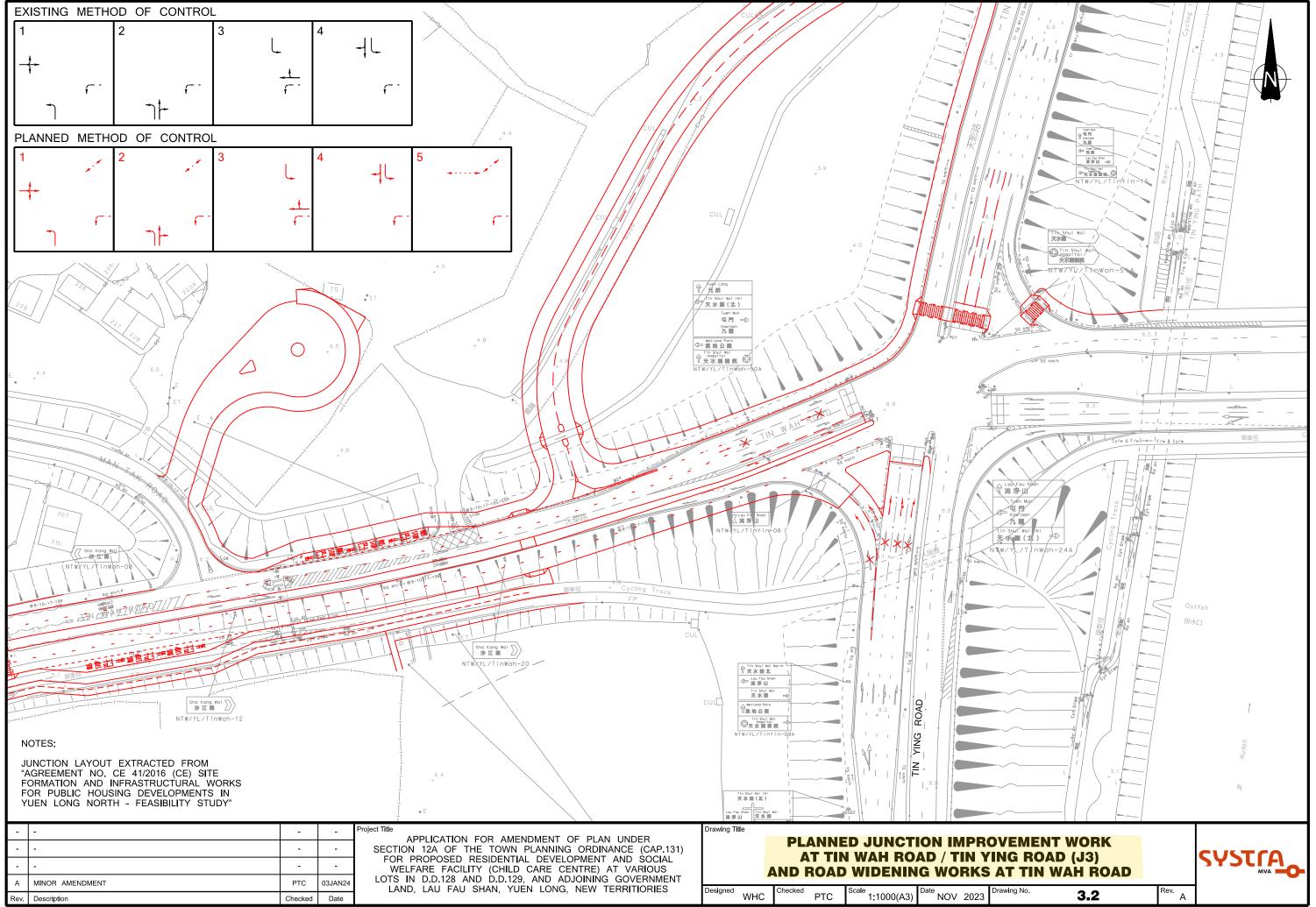


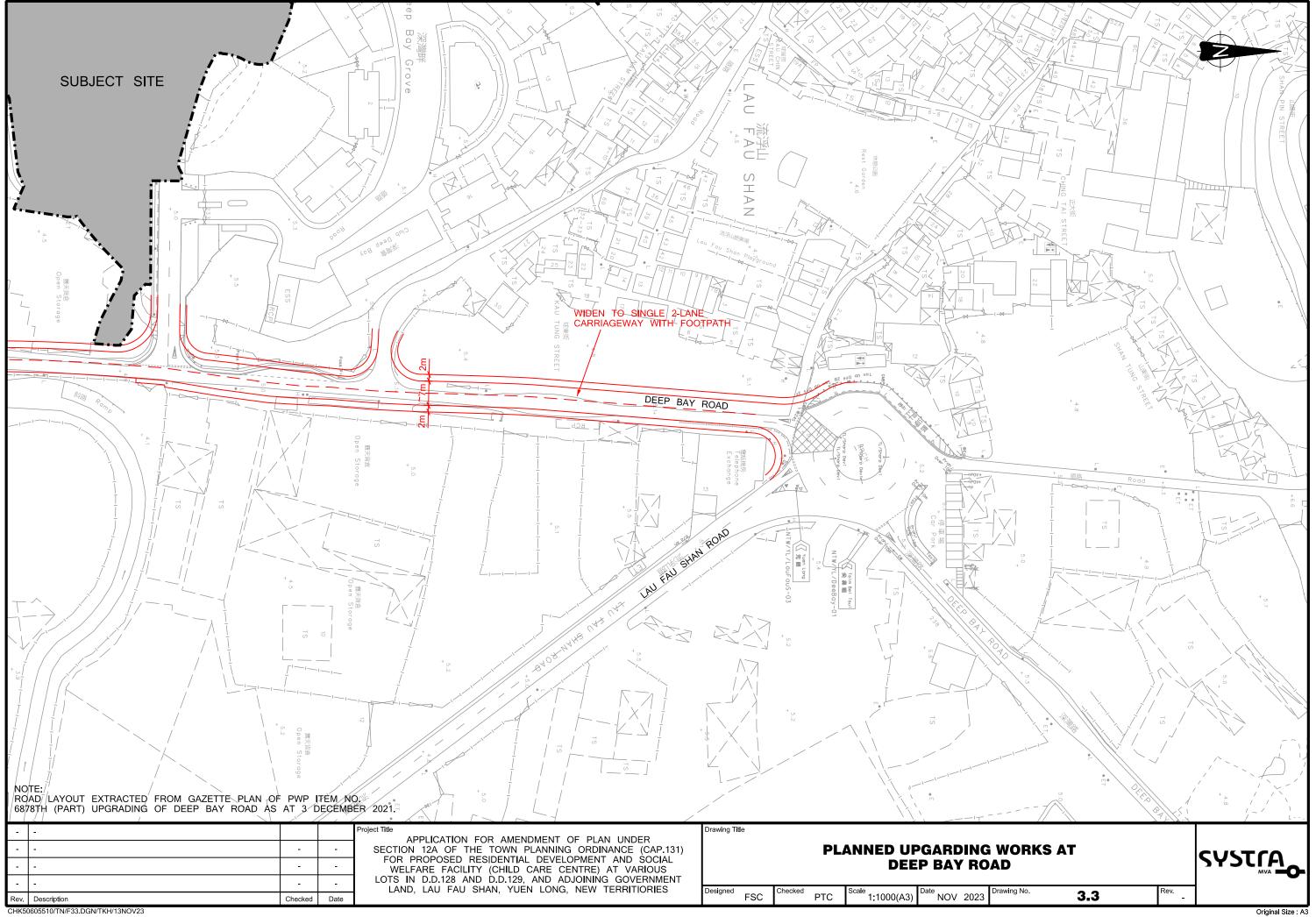


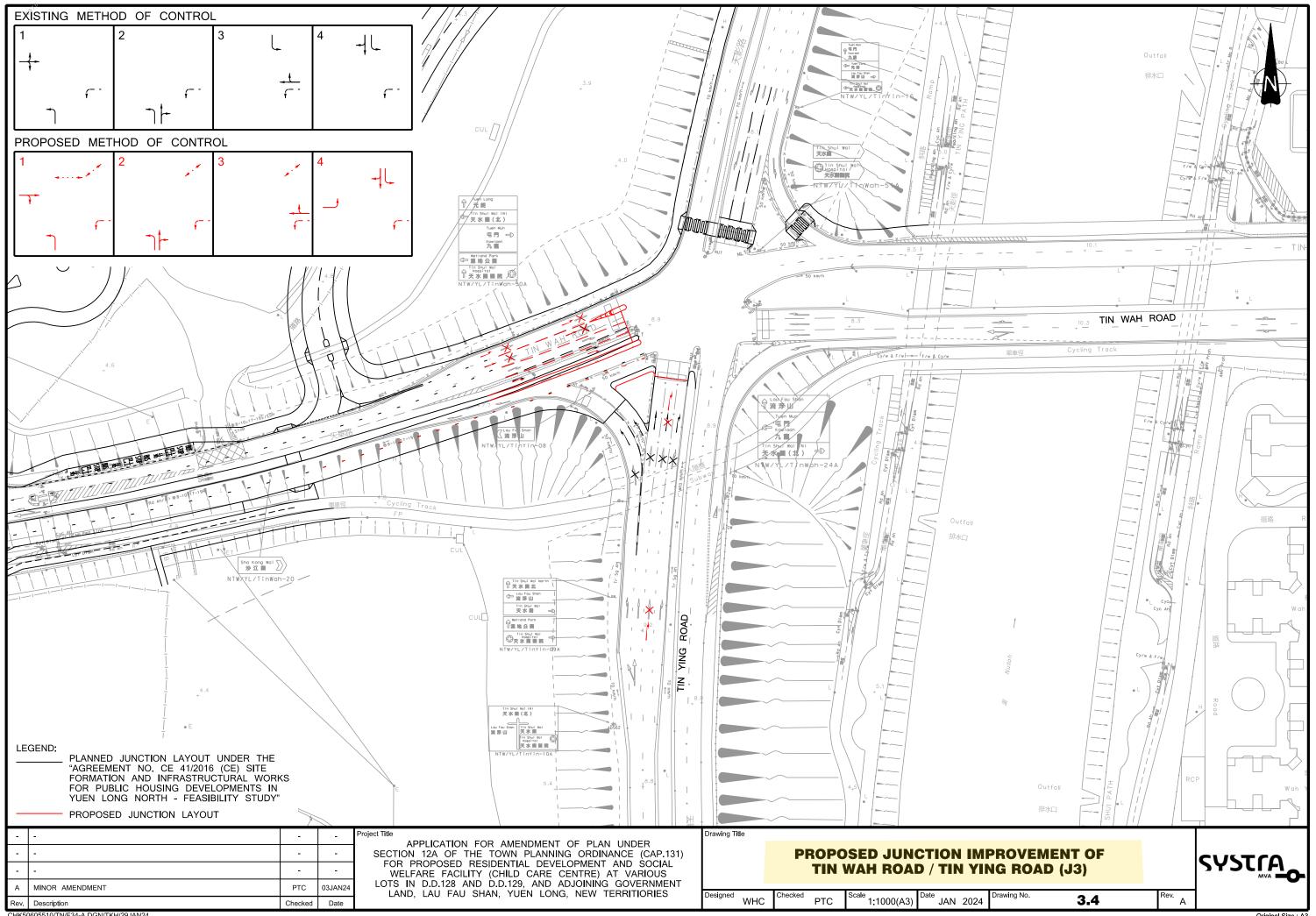














Annex A – Junction Calculation Sheets

Roundabout Capacity Calculation

									RFC:	0.40	0.34			
	1							1	Crtical Arm:	A	A			
D	0.51	1.50	V.11	100	1.15	0.10		310	320	0.07	V.1 T			
D	0.83	2.33 1.50	0.11 0.11	455	1.45 1.45	0.45 0.40		316	320	0.26	0.34			
B C	0.95 0.85	3.52	0.11	1066 706	1.45	0.52		986 524	1003 543	0.25 0.26	0.29 0.34			
A	0.95	2.06	0.11	625	1.45	0.43		514	507	0.40	0.34			
ARM	K	X_2	M	F	t_{D}	f_c		AM	PM	AM	PM			
CALCULA	TIONS								Q_{E}	RI	FC			
D	11	22	5	5				286	44					
C	33	148	0	5				143	187					
В	71	33	159	27				27	291					
from \ to	A 0	B 154	C 11	D 5				Circ 214	Entry 170					
PM FLOW	1		~	-					P.					
D	5	5	16	0				297	27					
C	11	115	5	5				192	137					
В	104	55	60	22				60	242					
from \ to	5	B 165	C 27	D 5				Circ 198	Entry 203					
AM FLOW	1	D	C	D				Circ	Enter					
D	1.50	1.50	1	14	38	42	0.00							
C	1.90	3.70	1.8	7.5	38	51	1.60							
A B	1.50 3.20	4.10 4.20	2.3 1.5	46 7.4	38 38	52 19.5	1.81 1.07							
ARM	V 1.50	e 4.10	L	r 46	D 29	Phi	S 1.91	_		С				
GEOMETI	RY													
									D —		—— B			
ARM D:	Access Roa													
ARM C:		ian Road Road NB app	roach											
ARM A: ARM B:	Deep Bay F Lau Fau Sh	Road SB app	roach							A I				
AM	PM	Weekend												
Year:	2036			Job No.:		CHK506055	10	Rev.:						
Scheme:	2036 - Refer	ence			d				Ref. No.: J1 Ref. No.:					
2 1	2026 2													

Roundabout Capacity Calculation

		A Applicat By Road / Lau			dential Dev	velopment i	n DD128	and DD129 Ref. No.:	Lau Fau Shar J2	1	
	2036 - Refer	ence (with pla	anned layout)					Ref. No.:			
Year:	2036			Job No.:		CHK50605	510	Rev.:			
AM	PM	Weekend									
ARM A:	Lau Fau Sh	nan Road SB	approach							À	
ARM B:	Tin Wah Ro	oad WB appi	roach								
ARM C:	Lau Fau Sh	nan Road NB	3 approach							\perp	
									(— в
										\bigvee	
CEOMETD	13 7										
GEOMETR ARM	v v	e	L	r	D	Phi	S			C	
A	5.50	7.50	15.6	11	36	65	0.21	_		C	
В	7.30	7.30	1	15	36	30	0.00				
C	5.20	6.50	2.1	15	36	66	0.99				
D											
AMELOW											
AM FLOWS from \ to	A A	В	C					Circ	Entry		
A	0	571	137					869	709		
В	440	267	522					137	1229		
C	170	602	0					707	773		
								1479	0		
DM EL OW											
PM FLOWS from \ to	A A	В	С					Circ	Entry		
A	0	714	170					1017	885		
В	429	308	368					170	1105		
C	143	709	0					736	852		
								1588	0		
 CALCULA	TIONS							ļ	$Q_{\rm E}$	RI	EC
ARM	K	X_2	M	F	$t_{\rm D}$	f_c		AM	PM	AM	PM
A	0.84	6.92	0.09	2096	1.46	0.73		1226	1135	0.58	0.78
В	0.98	7.30	0.09	2212	1.46	0.75		2074	2050	0.59	0.54
C	0.86	5.64	0.09	1708	1.46	0.65		1071	1055	0.72	0.81
								I	Crtical Arm:	C	C
									RFC:	0.72	0.81
. In accorda	nce with TPF	OM V2.4 & V2	Annenddir	,					KrC.	AM	PM
Calculated by		FSC	1ррепиим 2	Date:	Jan 2024		Checked by		PTC	4 3171	1 171

TRAFFIC SIGNALS CALCULATION **MVA HONG KONG LIMITED** Job No.: CHK50605510 J3 - Tin Ying Road / Tin Wah Road Design Year: 2036 Description: 2036 - Reference (with planned layout) Designed By: _ Checked By: PTC Revised Saturation Flow (pcu/hr) Pro. Turning (%) AM Peak PM Peak % Gradient Width Flow Left Critical y Critical y AM PΜ ΑM PM y Value y Value Approach (m) (pcu/hr) (pcu/hr) Tin Wah Road (EB) 3.400 25 27% 26% 1925 1925 0.151 257 0.134 290 4 Α Α 3.400 2095 2095 316 0.151 280 0.134 Α 3.400 15 1905 1905 480 0.252 0.252 427 0.224 0.224 3.400 15 1905 1905 479 0.251 427 0.224 Tin Ying Road (NB) * В 1,2 5.000 2025 2025 0.369 819 0.404 С 2 3.350 2090 2090 322 0.154 343 0.164 С 2 3.350 35 100% 100% 2005 2005 383 0.191 400 0.200 3.350 30 1990 1990 0.191 398 0.200 0.200 Tin Wah Road (WB) D 3.300 2085 2085 0.101 201 0.096 0.096 D 3 3.300 2085 2085 210 0.101 200 0.096 D 3 3.300 15 1895 1895 44 0.023 22 0.012 Tin Ying Road (SB) Е 3.300 1835 1835 66 0.036 27 0.015 ļ F 4 3.300 2085 2085 266 0.128 0.128 142 0.068 F 3.300 2085 2085 265 0.127 143 0.068 0.068 3.300 45 2020 2020 137 0.068 99 0.049 Pedestrian Crossing Gp 5 Min. Green + Flash = 26 1,2,5 Min. Green + Flash = Notes: Flow: (pcu/hr) Group A,C,D,F,Gp Group A,C,D,F,Gp Ν * 30 pcu/hr has been added to the saturation 77(66) 0.672 0.589 У У flows due to flared approach 137(99) 531(285) 66(27) **→** 529(471) L (sec) 43 L (sec) 43 44(22) 959(854) C (sec) 120 120 C (sec) 420(401) y pract. 0.578 y pract. 0.578 748(819) 322(343) 764(798) 890(540) R.C. (%) -14% R.C. (%) -2% Stage / Phase Diagrams 1. 5. ·E Hр Gp I/G= 2 I/G= 5 I/G= 5 I/G= 5 I/G= 4 26 I/G= 2 I/G= 5 I/G= I/G= 5 I/G= 4 26 Junction: J3 JAN, 2024 in Ying Road / Tin Wah Road

Roundabout Capacity Calculation

Junction:	J1 - Deep Ba	ay Road / Lau			aciitiai De	veropilient	III DD 120	Ref. No.:		1	
Scheme:	2036 - Desig	gn		T 1 3 7		ATT	-10	Ref. No.:			
Year:	2036	4 4		Job No.:		CHK50605	510	Rev.:			
AM	PM	Weekend								۸	
ARM A:		Road SB app	roach							A	
ARM B:	Lau Fau Sh										
ARM C:		Road NB app	oroach								
ARM D:	Access Roa	ad								1	
									D—()	— в
										T	
GEOMETI	RY										
ARM	v	e	L	r	D	Phi	S	_		Ċ	
A	1.50	4.10	2.3	46	33	52	1.81				
В	3.20	4.20	1.5	7.4	33	19.5	1.07				
C	1.90	3.70	1.8	7.5	33	51	1.60				
D	1.50	1.50	1	14	33	42	0.00				
AM FLOW	'S										
from \setminus to	A	В	C	D				Circ	Entry		
A	5	165	27	5				319	203		
В	104	55	145	22				60	327		
C D	11 5	236 5	5 16	5 0				192 418	258 27		
D	3	3	10	U				410	27		
PM FLOW	s										
from \ to	A	В	C	D				Circ	Entry		
A	0	154	11	5				276	170		
В	71	33	231	27				27	363		
C	33	210	0	5				143	249		
D	11	22	5	5				348	44		
	TIONS								0	D.	50
CALCULA ARM	TIONS K	X_2	M	F	t_{D}	$ m f_c$		AM	$Q_{\rm E}$ PM	RI AM	FC PM
A	0.95	2.06	0.07	625	1.47	0.44		463	480	0.44	0.35
В	0.95	3.52	0.07	1066	1.47	0.53		986	1003	0.33	0.36
C	0.85	2.33	0.07	706	1.47	0.45		523	542	0.49	0.46
D	0.94	1.50	0.07	455	1.47	0.40		269	295	0.10	0.15
									Crtical Arm:	C	C
									RFC:	0.49	0.46
	man with TDF	OM V2.4 & V2	2 Annanddir	2						AM	PM

Roundabout Capacity Calculation

		2A Applicat ay Road / Lau			dential De	velopment	n DD128	and DD129 Ref. No.:	Lau Fau Shar J2	1	
	2036 - Desig	gn (with plann	ned layout)					Ref. No.:			
Year:	2036			Job No.:		CHK50605	510	Rev.:			
AM	PM	Weekend									
ARM A:	Lau Fau Sh	nan Road SB	3 approach							Ā	
ARM B:	Tin Wah Ro	oad WB appi	roach								
ARM C:	Lau Fau Sh	nan Road NB	3 approach							丄	
									(1	— в
									('
									`	$\overline{}$	
GEOMETR	Y										
ARM	V	e	L	r	D	Phi	S	_		С	
A	5.50	7.50	15.6	11	36	65	0.21				
В	7.30	7.30	1	15	36	30	0.00				
С	5.20	6.50	2.1	15	36	66	0.99				
D											
ا AM FLOWS	S										
from \ to	A	В	C					Circ	Entry		
A	0	677	153					869	830		
В	519	267	522					153	1308		
C	175	602	0					786	778		
								1564	0		
DM EL OWE	,										
PM FLOWS from \ to	A	В	С					Circ	Entry		
A	0	769	177					1017	947		
В	494	308	368					177	1170		
C	149	709	0					802	858		
	1.,	, 0,						1660	0		
CALCULA								1	Q_{E}	Rl	
ARM	K	X ₂	M	F 2006	t _D	f _c		AM	PM	AM	PM
A	0.84	6.92	0.09	2096	1.46	0.73		1226	1135	0.68	0.83
В	0.98	7.30	0.09	2212	1.46	0.75		2063	2044	0.63	0.57
С	0.86	5.64	0.09	1708	1.46	0.65		1027	1018	0.76	0.84
I								1	Crtical Arm:	C	C
									RFC:	0.76	0.84
· In accordar	ice with TPL	OM V2.4 & V2	2.Appenddix 2	?						AM	PM
Calculated by		FSC		Date:	Jan 2024		Checked by	V*	PTC		

TRAFFIC SIGNALS CALCULATION **MVA HONG KONG LIMITED** Job No.: CHK50605510 J3 - Tin Ying Road / Tin Wah Road Design Year: 2036 Description: 2036 - Design (with planned layout) Designed By: _ Checked By: PTC Revised Saturation Flow (pcu/hr) Pro. Turning (%) AM Peak PM Peak % Gradient Width Right Flow Left Critical y Critical y AM PΜ ΑM PM y Value y Value Approach (m) (pcu/hr) (pcu/hr) Tin Wah Road (EB) 3.400 25 24% 24% 1925 1925 0.164 270 0.140 315 4 Α Α 3.400 2095 2095 342 0.163 294 0.140 Α 3.400 15 1905 1905 507 0.266 0.266 441 0.231 0.231 3.400 15 1905 1905 507 0.266 441 0.231 Tin Ying Road (NB) * В 1,2 5.000 2025 2025 0.393 858 0.424 С 2 3.350 2090 2090 322 0.154 343 0.164 С 2 3.350 35 100% 100% 2005 2005 383 0.191 400 0.199 3.350 30 1990 1990 0.191 398 0.200 0.200 Tin Wah Road (WB) D 3.300 2085 2085 0.108 214 0.103 0.103 D 3 3.300 2085 2085 226 0.108 214 0.102 D 3 3.300 15 1895 1895 44 0.023 22 0.012 Tin Ying Road (SB) Е 3.300 1835 1835 66 0.036 27 0.015 F 4 3.300 2085 2085 266 0.128 0.128 142 0.068 F 3.300 2085 2085 265 0.127 143 0.068 0.068 3.300 45 2020 2020 137 0.068 99 0.049 Pedestrian Crossing Gp 5 Min. Green + Flash = 26 1,2,5 Min. Green + Flash = Notes: Flow: (pcu/hr) Group A,C,D,F,Gp Group A,C,D,F,Gp Ν * 30 pcu/hr has been added to the saturation 77(66) 0.694 0.603 У У flows due to flared approach 137(99) 531(285) 66(27) → 580(498) L (sec) 43 L (sec) 43 44(22) 1014(882) C (sec) 120 120 C (sec) 452(428) y pract. 0.578 0.578 y pract. 796(858) 322(343) 764(798) 890(540) R.C. (%) -17% R.C. (%) -4% Stage / Phase Diagrams 1. 5. ·E Hр Gp I/G= 2 I/G= 5 I/G= 5 I/G= 5 I/G= 4 26 I/G= 2 I/G= 5 I/G= I/G= 5 I/G= 4 26 Junction: J3 JAN, 2024 in Ying Road / Tin Wah Road

TRAFFIC SIGNALS CALCULATION **MVA HONG KONG LIMITED** Job No.: CHK50605510 J3 - Tin Ying Road / Tin Wah Road Design Year: 2036 Description: 2036 - Design (Proposed Improvement on planned layout) Designed By: FSC Checked By: PTC Revised Saturation Flow (pcu/hr) Pro. Turning (%) AM Peak PM Peak % Width Flow Left Critical y Critical y PM AM PM y Value y Value Approach (m) (pcu/hr) (pcu/hr) Tin Wah Road (EB) 3,400 1845 1845 0.042 0.036 25 66 77 3.400 2095 2095 580 0.277 0.277 498 0.238 0.238 Α Α 3.400 15 1905 1905 0.266 441 0.231 15 1905 0.266 441 0.231 1,2 5.000 2025 2025 0.393 0.424 Tin Ying Road (NB) * 796 3.350 2090 2090 322 0.154 343 0.164 2 3.350 35 2005 2005 383 0.191 401 0.200 0.200 С 2 3.350 30 1990 1990 381 0.191 0.191 397 0.200 D 3.300 2085 2085 226 0.108 0.108 214 0.103 0.103 Tin Wah Road (WB) 3.300 2085 2085 226 0.108 0.102 D 3 3.300 15 1895 1895 44 0.023 22 0.012 Tin Ying Road (SB) Е 3.300 1835 1835 66 0.036 27 0.015 Е 4 3.300 2085 2085 266 0.128 0.128 143 0.069 0.069 Ε 4 3.300 2085 2085 265 0.127 142 0.068 Ε 4 3.300 45 2020 2020 137 0.068 99 0.049 Pedestrian Crossing Gp Min. Green + Flash = 26 1,2,3 Min. Green + Flash = Notes: Flow: (pcu/hr) Group B,D,E A,C,D,E Group B,D,E A,C,D,E N * 30 pcu/hr has been added to the 77(66) 0.629 0.704 0.595 0.609 У У saturation flows due to flared approach 137(99) 531(285) 66(27) → 580(498) L (sec) 12 16 L (sec) 12 16 44(22) 1014(882) 120 120 120 120 C (sec) C (sec) 452(428) y pract. 0.810 0.780 0.810 0.780 y pract. 796(858) 322(343) 764(798) 890(540) R.C. (%) 29% 11% R.C. (%) 36% 28% Stage / Phase Diagrams -->*⊭*′Hp $\mathbf{G}_{\mathbf{p}}$ I/G= 5 I/G= 5 I/G= 5 I/G= I/G= 5 I/G= 5 I/G= I/G= 5 I/G: Date Junction: J3 JAN. 2024 Tin Ying Road / Tin Wah Road