PROPOSED MINOR RELAXATION OF PLOT RATIO RESTRICTION FOR PERMITTED FLAT AND PROPOSED SHOP AND SERVICES USES AT LOTS 4614 AND 4615 RP IN D.D. 116, LOTS 1753 S.B SS.3 (PART), 1753 S.B RP (PART), 1756 S.S (PART), 1756 RP (PART), 1757, 1758 RP AND 1760 RP IN D.D. 120, AND ADJOINING GOVERNMENT LAND, TAI KEI LENG, YUEN LONG, NEW TERRITORIES

Prepared for

Henderson Land Development Company Limited

Prepared by Ramboll Hong Kong Limited

PROPOSED MINOR RELAXATION OF PLOT RATIO RESTRICTION FOR PERMITTED FLAT AND PROPOSED SHOP AND SERVICES USES AT LOTS 4614 AND 4615 RP IN D.D. 116, LOTS 1753 S.B SS.3(PART), 1753 S.B RP (PART), 1756 S.A (PART), 1756 RP(PART), 1757, 1758 RP AND 1760 RP IN D.D. 120, AND ADJOINING GOVERNMENT LAND, TAI KEI LENG, YUEN LONG, NEW TERRIRORIES

QUALITATIVE AIR IMPACT ASSESSMENT



AQIA Report PROPOSED MINOR RELAXATION OF PLOT RATIO RESTRICTION FOR PERMITTED FLAT AND PROPOSED SHOP AND SERVICES USES AT LOTS 4614 AND 4615 RP IN D.D. 116, LOTS 1753 S.B SS.3 (PART), 1753 S.B RP (PART), 1756 S.S (PART), 1756 RP (PART), 1757, 1758 RP AND 1760 RP IN D.D. 120, AND ADJOINING GOVERNMENT LAND, TAI KEI LENG, YUEN LONG, NEW TERRITORIES Date March 2024 Prepared by Kyle Kam Assistant Environmental Consultant ow Signed Approved by Tony Cheng Senior Manager Signed Project Reference **HENYLTSHEI00**

Document No.

No part of this document may be reproduced or transmitted, in any form or by any means electronic, mechanical, photographic, recording or otherwise, or stored in a retrieval system of any nature without the written permission of Ramboll Hong Kong Ltd, application for which shall be made to Ramboll Hong Kong Ltd, 21/F, BEA Harbour View Centre, 56 Gloucester Road, Wan Chai, Hong Kong.

Disclaimer: This report is made on behalf of Ramboll Hong Kong Ltd. No individual is personally liable in connection with the preparation of this report. By receiving this report and acting on it, the client or any third party relying on it accepts that no individual is personally liable in contract, tort or breach of statutory duty (including negligence).

Ramboll Hong Kong Limited

21/F, BEA Harbour View Centre 56 Gloucester Road, Wan Chai, Hong Kong

Tel: (852) 3465 2888 Fax: (852) 3465 2899 Email: hkinfo@ramboll.com

Q:\Projects\HENYLTSHEI00\04 Deliverables\02 AQIA Report\R9175_v1.1.docx

R9175_v1.1



PROPOSED MINOR RELAXATION OF PLOT RATIO RESTRICTION FOR PERMITTED FLAT AND PROPOSED SHOP AND SERVICES USES AT LOTS 4614 AND 4615 RP IN D.D. 116, LOTS 1753 S.B SS.3 (PART), 1753 S.B RP (PART), 1756 S.S (PART), 1756 RP (PART), 1757, 1758 RP AND 1760 RP IN D.D. 120, AND ADJOINING GOVERNMENT LAND, TAI KEI LENG, YUEN LONG, NEW TERRITORIES

CHAPTERS

Page

1.	IN	TRODUCTION	1-3
	1.1	Project Background	1-3
	1.2	Subject Site and its Environs	1-4
	1.3	The Proposed Development	1-4
2.	AI	R QUALITY IMPACT ASSESSMENT	2-1
	2.1	Introduction	2-1
	2.1 2.2	Introduction Construction Phase Air Quality Impact	
	2.1		2-1
	2.2	Construction Phase Air Quality Impact	2-1 2-3

TABLES

Table 2.1	Summary of Representative Air Sensitive Receivers	2-1
Table 2.2	HKPSG's Recommended Minimum Buffer Distance from Roads	2-3

FIGURES

Figure 1.1	Location of Subject Site and its Environ
Figure 2.1	Location of Representative Air Sensitive Receivers during Construction Phase
Figure 2.2	Distance between Proposed Development and Surrounding Roads

APPENDICES

Appendix 1.1Master Layout Plans and Sections of the Proposed DevelopmentAppendix 2.1Transport Department's (TD) endorsement on Road Type of Adjacent
Road of Subject Site



1. INTRODUCTION

1.1 Project Background

RAMBOLL

1.1.1 The Proposed Development is located at Residential Group B under the Draft Yuen Long Outline Zoning Plan (OZP) No. S/YL/26 which is designated for residential use. Below is the extract of the notes of the Yuen Long OZP for the use.

- 8 -

S/YL/26

Column 1	Column 2	
Uses always permitted	Uses that may be permitted with or without conditions on application to the Town Planning Board	
Flat	Ambulance Depot	
Government Use (Police Reporting Centre,	Eating Place	
Post Office only)	Educational Institution	
House	Government Refuse Collection Point	
Library	Government Use (not elsewhere specified)	
Residential Institution	Hospital	
School (in free-standing purpose-designed	Hotel	
building only)	Institutional Use (not elsewhere specified)	
Utility Installation for Private Project	Off-course Betting Centre	
	Office	
	Petrol Filling Station	
	Place of Entertainment	
	Place of Recreation, Sports or Culture	
	Private Club	
	Public Clinic	
	Public Convenience	
	Public Transport Terminus or Station	
	Public Utility Installation	
	Public Vehicle Park (excluding container vehicle)	
	Recyclable Collection Centre	
	Religious Institution	
	School (not elsewhere specified)	
	Shop and Services	
	Social Welfare Facility	
	Training Centre	

RESIDENTIAL (GROUP B)

1.1.2 Under the Column 1, flat and residential institution "i.e. residential use" is always permitted to be constructed at the Subject Site. The plot ratio of the residential use under the OZP is 3.5 and with a maximum building height of 25 storeys (excluding basement car park). As such, existing residential development "Sereno Verde" is located immediate east of the Subject Site.

1-3

- 1.1.3 Figure 1.1 shows the location of the Subject Site and the surrounding developments.
- 1.1.4 During the land exchange application, as per the Transport Department's request, a strip of land along the Tai Shu Ha Road East has to be reserved as non-building area of the proposed development. This trip of land is reserved with a view not to jeopardizing the potential road widening works in the future, if necessary. Under current status, there is no planning for the road widening of Tai Shu Ha Road East from neither the Transport Department nor the project proponent. Similarly, there is also another non-building area along Tai Tong Road reserved for road widening if there is a plan in future.
- 1.1.5 Under this current planning application, the Applicant proposed to have 20% plot ratio relaxation, i.e. to have an additional 4 storeys increase from 20 storeys to 24 storeys.
- 1.1.6 Ramboll Hong Kong Limited (the Consultant) has been commissioned by the Applicant to conduct this qualitative air quality impact assessment in relation to the planning application. Architectural drawings and technical information of the Subject Site were provided by project proponent.
- 1.2 Subject Site and its Environs
- 1.2.1 The Subject Site is located at the junction of Tai Tong Road and Tai Shu Ha Road East. The site is currently zoned as "Residential Group B (R(B))".
- 1.2.2 The Subject Site is bounded by road carriageways, Tai Tong Road to the north and Tai Shu Ha Road East to the southwest of the Subject Site. Tai Shu Ha Road West is located further southwest of the Subject Site; while Yuen Long Highway is located further south of the Subject Site. An existing residential development "Sereno Verde" is located to the northeast of the Subject Site.
- 1.2.3 Figure 1.1 shows the location of the Subject Site and the surrounding environs.
- 1.3 The Proposed Development
- 1.3.1 The Proposed Development will mainly comprise of 1 residential tower with 25 storeys (the maximum building height is 101 mPD). As shown in the section, club house and E/M use are located at ground floor and 1st floor. Residential storeys start from 2/F to 24/F.
- 1.3.2 Master layout plans and sections of the Proposed Development are shown in Appendix1.1.

RAMBOLL

2. AIR QUALITY IMPACT ASSESSMENT

2.1 Introduction

2.1.1 This air quality impact assessment is prepared to evaluate potential air quality impact on the Proposed Development as well as potential impact to the surroundings, if any.

2.2 Construction Phase Air Quality Impact

Fugitive Dust Emission

- 2.2.1 The major concern of air quality impact during the construction phase will be the potential fugitive dust emission. The major dust emission sources during the construction phase of the Subject Site are expected to arise from construction activities during site formation stage such as:
 - Excavation resulting in exposed ground vulnerable to air erosion;
 - Earth moving, loading and unloading of excavated material;
 - Wind effect on material stockpiling; and
 - Vehicle movements on haul roads and over the construction site.
- 2.2.2 There will be potential impacts from the criteria pollutants (e.g., nitrogen oxides (NOx), sulphur dioxide (SO₂), and carbon monoxide (CO)) from exhaust emission. Emission from diesel trucks for the haulage of materials and construction plants will contain high percentage of smoke particulate and unburned hydrocarbons in comparison with petrol driven vehicles. Ultra-low sulphur diesel (ULSD) with sulphur content not exceeding 0.005% by weight will be used as fuel to minimize SO₂ emission. Impact on the existing air quality is considered limited. In all circumstances, the contractor will be required to observe all relevant regulations and maintain all equipment in good condition to avoid any excessive emission. Under the Air Pollution Control (Non-road Mobile Machinery) (Emission) Regulation, only approved or exempted non-road mobile machineries (including mobile generator, air compressor, excavator, crawler crane, bulldozer and etc.) with a proper label are allowed to be used in the construction site.
- 2.2.3 In addition, availability of electricity supply during construction of the project will be explored and such requirement will be specified in future contract. If available, contractor should maximise use of electricity and with least reliance of diesel fuelled equipment (e.g., for electricity powered stationary equipment such as pump instead of using generator).

Representative Air Sensitive Receivers (ASRs)

2.2.4 The Subject Site is located in rural area. There are a number of village and residential developments in the vicinity, which are considered as ASRs. These representative ASRs are shown in Table 2.1 and tabulated below. Figure 2.1 shows the location of these existing ASRs.

ASR	Description	Туре	Approximate Horizontal Distance to the Proposed Development
ASR01	Sereno Verde Block 7	R(B)	~32m to the northeast
ASR02	Sereno Verde Block 6	R(B)	~88m to the northeast



PROPOSED MINOR RELAXATION OF PLOT RATIO RESTRICTION FOR PERMITTED FLAT AND PROPOSED SHOP AND SERVICES USES AT LOTS 4614 AND 4615 RP IN D.D. 116, LOTS 1753 S.B SS.3 (PART), 1753 S.B RP (PART), 1756 S.S (PART), 1756 RP (PART), 1757, 1758 RP AND 1760 RP IN D.D. 120, AND ADJOINING GOVERNMENT LAND, TAI KEI LENG, YUEN LONG, NEW TERRITORIES

ASR03	Sereno Verde Block 5	R(B)	~92m to the northeast
ASR04	Sereno Verde Block 3	R(B)	~130m to the southeast
ASR05 Village near the Tai Shu Ha Road West		V	~39m to the Southwest
ASR06	Village near the Tai Shu Ha Road West	V	~1m to the Southwest
ASR07	Village near the Tai Shu Ha Road West	V	~1m to the West

Mitigation Measures for Fugitive Dust Emission

2.2.5 Fugitive dust emission arising from construction activities can be effectively suppressed by incorporating proper mitigation measures into work procedures through contractual clauses, good site management, and close monitoring by the resident engineers. The contractor shall be required to follow the requirements of the Air Pollution Control (Construction Dust) Regulations. With the adoption of good practices, it is expected that emission of construction dust can be kept at an acceptable level. The recommended dust mitigation measures are described below. In addition, EPD's recommended pollution control clause for construction contracts will be incorporated and required in future tender document to ensure that all relevant environmental protection and pollution control ordinances are observed and complied.

General Site Management

- 2.2.6 Appropriate working methods should be devised and arranged to minimise dust emissions and to ensure any installed control system and/or measures are operated and/or implemented in accordance with their design merits. No free falling of construction debris should be allowed, which should be let down by hoist or enclosed tunnel to the ground.
- 2.2.7 Frequent mist/water spraying should be applied on dusty areas. The frequency of spraying will depend upon local conditions such as rainfall, temperature, wind speed and humidity. The amount of water spraying should be just enough to dampen the material without over-watering which could result in surface water runoff.
- 2.2.8 Hoarding of not less than 2.4m high from ground level along site boundary, which is next to a road or other public area should be provided.

Vehicles and Unpaved Site Roads

2.2.9 Dust emission from unpaved roads comes predominantly from travelling of vehicles. Areas within the site where there are regular vehicle movements should have an approved hard surface. Speed controls at an upper limit of 10km/hr should be imposed and their movements should be confined to designed roadways within the site. All dusty vehicle loads should have side and tail boards covered by tarpaulin extending at least 300mm over the edges of the side and tail boards. Wheel-wash troughs and hoses should be provided at exit points of the site.

Material Stockpiling and Handling

2.2.10 The amount of stockpiling should be minimised where possible. Construction material or debris should be covered and stored inside enclosed areas. Other control measures such as enclosed or semi-enclosed windboard should be used, where applicable, to minimise dust emission. Regular watering is needed at areas such as storage piles, where there could be potential dust emission. Placing dusty material storage piles near ASRs should be prevented.



- 2.2.11 Moreover, as the Subject Site is close to the nearby ASRs (i.e. Sereno Verde Block 3, 5, 6 and 7 and village near Tai Shu Ha Road West). The following control measures are suggested to minimise the potential construction impact to the nearby ASRs:
 - Plan site layout so that machineries, dust causing activities and stockpiling are away from receptors as far as possible;
 - Higher site hoarding (>=3m) should be implemented where there are receptors at close proximity to the construction site and dusty activities;
 - Haul road shall be away from the project boundary as much as possible.

2.3 Operational Phase Air Quality Impact

Industrial Emission Impact

- 2.3.1 The Subject Site is surrounded by residential developments (to the Northeast and Southeast of the Subject site), Open Space (to the Southwest and Northwest of the Subject Site), and Village Type Development (to the West of the Subject Site).
- 2.3.2 According to the observation in desktop review and the site visit carried out in October 2023 (See Appendix 2.1), there is no emission source such as chimney stack or any other emission like fluff, odour, smoke identified within 200m from the Subject Site. In addition, during the site visit, no air/odour nuisance from the nearby areas (e.g., Tai Sang Feeds Co., Ltd, nearby nullah and workshops) was found at the site boundary of the proposed development.
- 2.3.3 No adverse air quality impact due to industrial emission and any other emission from fixed sources is expected.

Vehicular Emission Impact

- 2.3.4 The Subject Site is surrounded by Tai Shu Ha Road East to the west, and Tai Tong Road to the North.
- 2.3.5 Table 3.1 in Chapter 9 of Hong Kong Planning Standards and Guidelines (HKPSG) has been referenced (shown below as Table 2.2) for provision of buffer separation from identified air pollution sources in the vicinity.

Pollution Source	Parameter	Buffer Distance	Permitted Uses	
Road and	Type of Road			
Highways	Trunk Road and Primary Distributor	>20m	Active and passive recreation uses	
		3 - 20m	Passive recreational uses	
		<3m	Amenity areas	
	District Distributor	>10m	Active and passive recreational uses	
		<10m	Passive recreational uses	
	Local Distributor	>5m	Active and passive recreational uses	
		<5m	Passive recreational uses	
	Under Flyovers	<5m	Passive recreational uses	

 Table 2.2
 HKPSG's Recommended Minimum Buffer Distance from Roads

2.3.6 The endorsement of the road type of the adjacent road from Transport Department is attached in Appendix 2.2. It is clarified that there is no road widening road of Tai Shu Ha Road East and Tai Tong Road. As mentioned in Section 1.1.4, there is a trip of non-building area along the existing road kerb of the Tai Shu Ha Road East and Tai



Tong Road. The non-building areas are reserved with a view not to jeopardizing the potential road widening works in the future, if necessary. Under current status, there is no planning for the road widening of Tai Shu Ha Road East and Tai Tong Road from neither the Transport Department nor the project proponent.

- 2.3.7 Figure 2.2 shows the distance between the Proposed Development and surrounding road. Based on the setback, the proposed development has a separation to the existing Tai Shu Ha Road East larger than 5m which comply with the relevant buffer distance 5m of local road requirement stipulated in Table 3.1 of Chapter 9 Environment. Besides, it is confirmed that there no air-sensitive uses of the proposed development including openable window, fresh air intake and recreational use in the open space located within the relevant buffer distance 5m of local road requirement stipulated in Table 3.1 of Chapter 9 Environment.
- 2.3.8 Therefore, it is considered that the future occupant would not be subject to adverse air quality impact.
- 2.4 Conclusion
- 2.4.1 Potential air quality impacts arising during construction phase of the Proposed Development have been assessed. With the implementation of effective environmental mitigation measures, the potential impacts are anticipated to be insignificant. In conclusion, it is envisaged that construction phase environmental impacts arising from the Proposed Development would be insignificant.
- 2.4.2 As confirmed by site survey in Oct 2023, there is no industrial emission identified within 200m from the Proposed Development, which meets the buffer distance requirement under the HKPSG. In addition, the relevant HKPSG vehicular buffer distance to the Proposed Development is fulfilled.
- 2.4.3 Furthermore, The air sensitive uses in the Proposed Development including fresh air intake location, openable window and active recreational uses are designed to meet the buffer distance requirement with respect to the nearest existing carriageways.
- 2.4.4 Therefore, no adverse air quality impact during both construction and operational phases for the Proposed Development are anticipated.

RAMBOLL

3. CONCLUSION

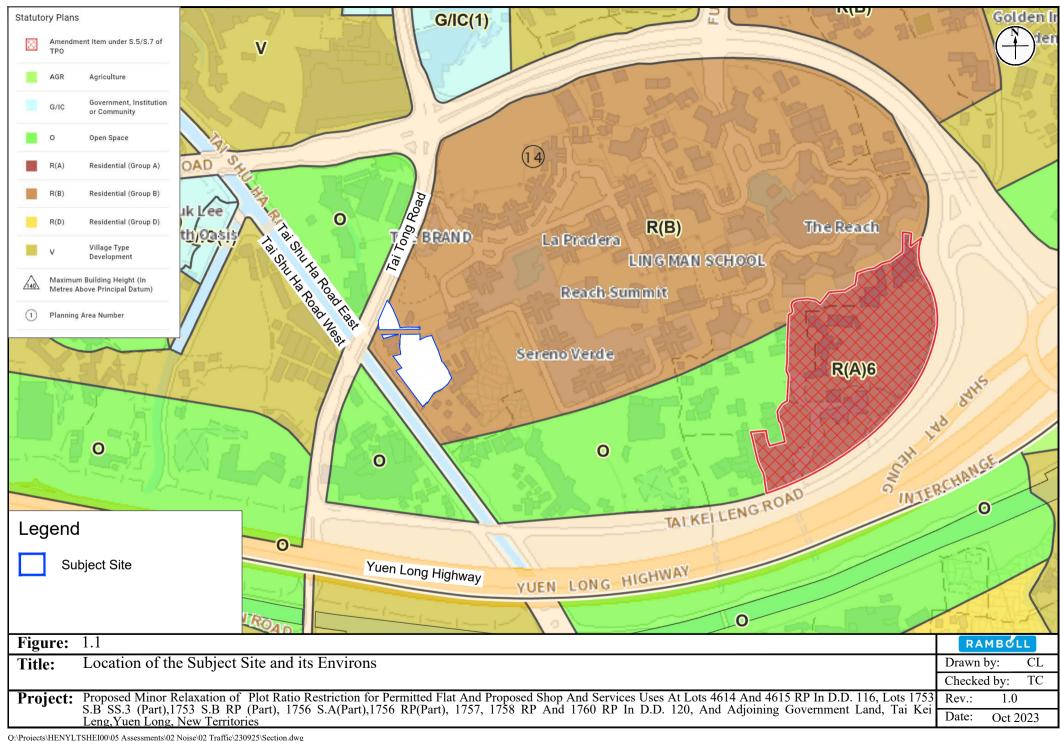
- 3.1.1 The Proposed Development is located at Residential Group B under the Draft Yuen Long Outline Zoning Plan (OZP) No. S/YL/26 which is designated for residential use. The current planning application is to apply for the minor plot ratio relaxation, i.e. an increase of the residential floors. According to the project proponent, there will be an increase of four residential floors on top of the proposed development.
- 3.1.2 A strip of land along the Tai Shu Ha Road East and Tai Tong Road have to be reserved as non-building area of the proposed development. The non-building areas are solely reserved with a view not to jeopardizing the potential road widening works in the future, if necessary. Under current status, there is no planning for the road widening of Tai Shu Ha Road East and Tai Tong Road from neither the Transport Department nor the project proponent.
- 3.1.3 Two potential air quality impacts, construction phase and operation phase, have been reviewed in this qualitative noise impact review.
- 3.1.4 With adequate construction phase mitigation measures, the potential construction dust impact from the Proposed Development to the adjacent Air Sensitive Receivers would be minimized.
- 3.1.5 As confirmed by site survey in Oct 2023, there is no industrial emission identified within 200m from the Proposed Development, which meets the buffer distance requirement under the HKPSG. In addition, the relevant HKPSG vehicular buffer distance to the Proposed Development is fulfilled.
- 3.1.6 As mentioned above, the air sensitive uses in the Proposed Development including fresh air intake location, openable window, fresh air intake and recreational use in the open space are designed to meet the buffer distance requirement with respect to the nearest existing carriageways.
- 3.1.7 Therefore, no adverse air quality impact during both construction and operational phases for the Proposed Development are anticipated.

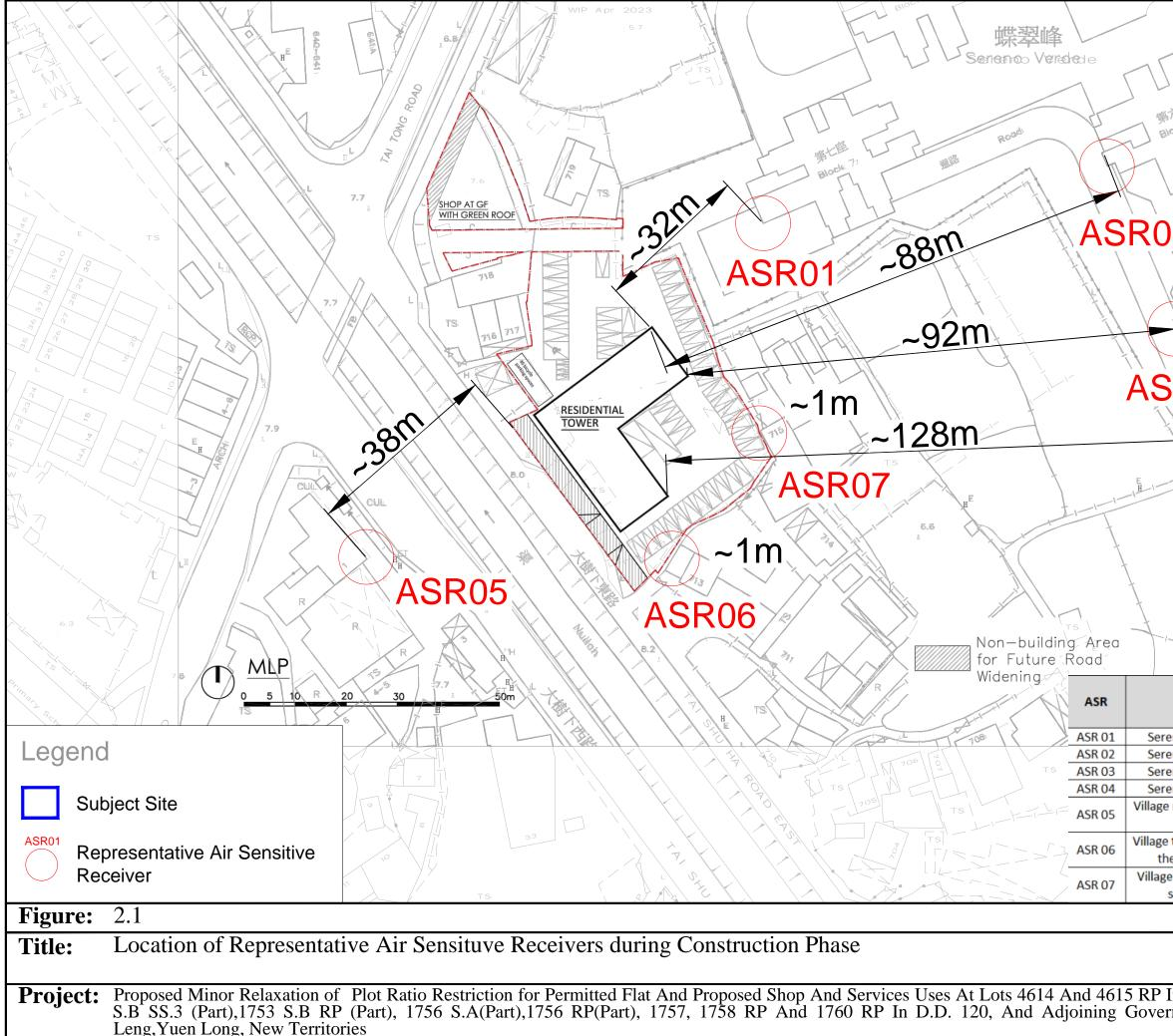
RAMBOLL

Proposed Minor Relaxation of Plot Ratio Restriction for Permitted Flat and Proposed Shop and Services Uses at Lots 4614 and 4615 RP in D.D. 116, Lots 1753 S.B SS.3 (Part), 1753 S.B RP (Part), 1756 S.S (Part), 1756 RP (Part), 1757, 1758 RP and 1760 RP in D.D. 120, and Adjoining Government Land, Tai Kei Leng, Yuen Long, New Territories

Figures







 $\label{eq:projects} Q: Projects HENYLTSHEI00 \\ 05 \ Assessments \\ 02 \ Noise \\ 02 \ Traffic \\ 230925 \\ Section \\ 231017. \\ dwg \\ Projects \\ P$

大陸 Nock 60	Po	edium
	Block 5	Podium
SR03	ASR	BIOCK 3 04
		7.2 Annrovimate Horizontal

Description	Туре	Approximate Horizontal Distance to the Proposed	
		Developemnt	
eno Verde Block 7	R(B)	~32m to the northeast	
eno Verde Block 6	R(B)	~88m to the northeast	
eno Verde Block 5	R(B)	~92m to the northeast	
eno Verde Block 3	R(B)	~130m to the northeast	
e near the Tai Shu Ha Road West	V	~39m to the northeast	
e to the Southwest of ne site boundary	V	~1m to the northeast	
e to the West of the site boundary	V	~1m to the northeast	
		RAMBOLL	
		Drawn by: CL	
		Checked by: TC	
In D.D. 116, Lo		Rev.: 1.0	
rnment Land, T	ai Kel	Date: Oct 2023	



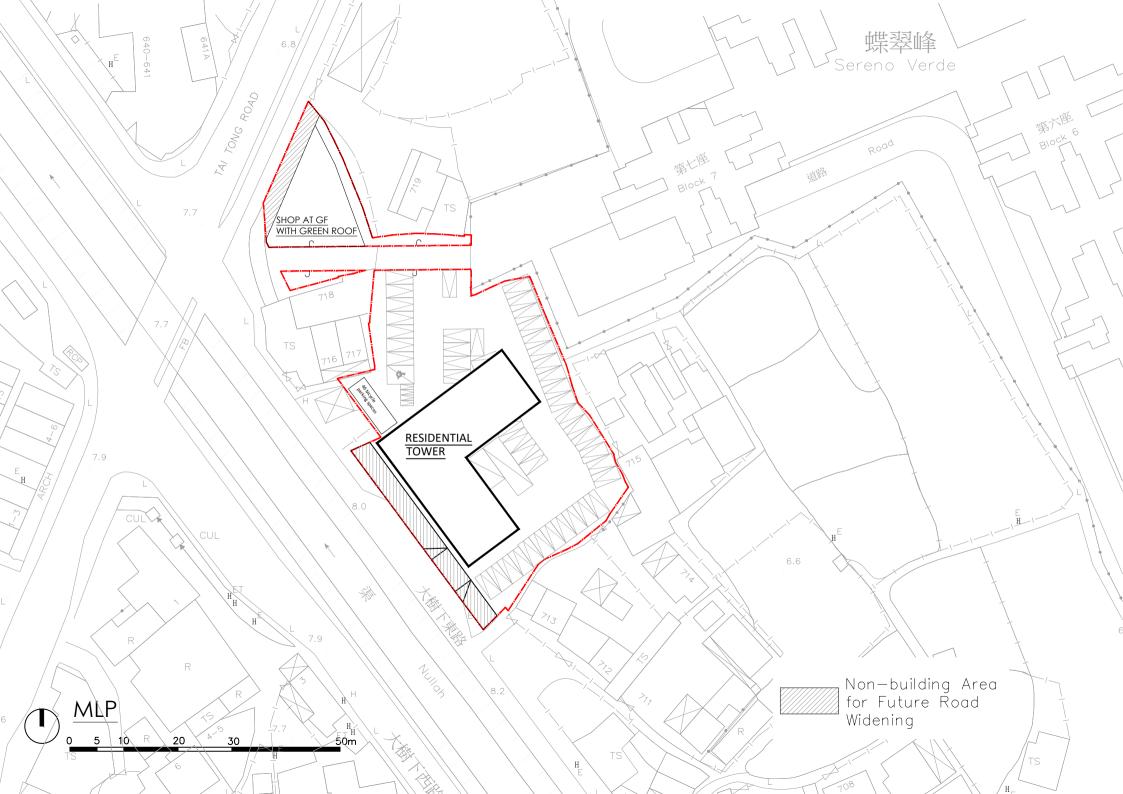
No air-sensitives use of proposed development including openable window, fresh air intake and recreational use in the open sapce located within the relevant buffer distance sm of local road requirement stipulated in Table 3.1 of Chapter 9 - Environment.	
Figure: 2.2	RAMBOLL
Title: Distance Between the Proposed Development and Surrounding Roads	Drawn by: KK
	Checked by: TC
Project: Proposed Minor Relaxation of Plot Ratio Restriction for Permitted Flat And Proposed Shop And Services Uses At Lots	Rev.: 1.0
4614 And 4615 RP In D.D. 116, Lots 1753 S.B SS.3 (Part),1753 S.B RP (Part), 1756 S.A(Part),1756 RP(Part), 1757, 1758 RP And 1760 RP In D.D. 120, And Adjoining Government Land, Tai Kei Leng, Yuen Long, New Territories	Date: Mar 2024

Proposed Minor Relaxation of Plot Ratio Restriction for Permitted Flat and Proposed Shop and Services Uses at Lots 4614 and 4615 RP in D.D. 116, Lots 1753 S.B SS.3 (Part), 1753 S.B RP (Part), 1756 S.S (Part), 1756 RP (Part), 1757, 1758 RP and 1760 RP in D.D. 120, and Adjoining Government Land, Tai Kei Leng, Yuen Long, New Territories


Appendix 1.1

Master Layout Plans and Sections of the Proposed Development





SECTION A-A



+101.00

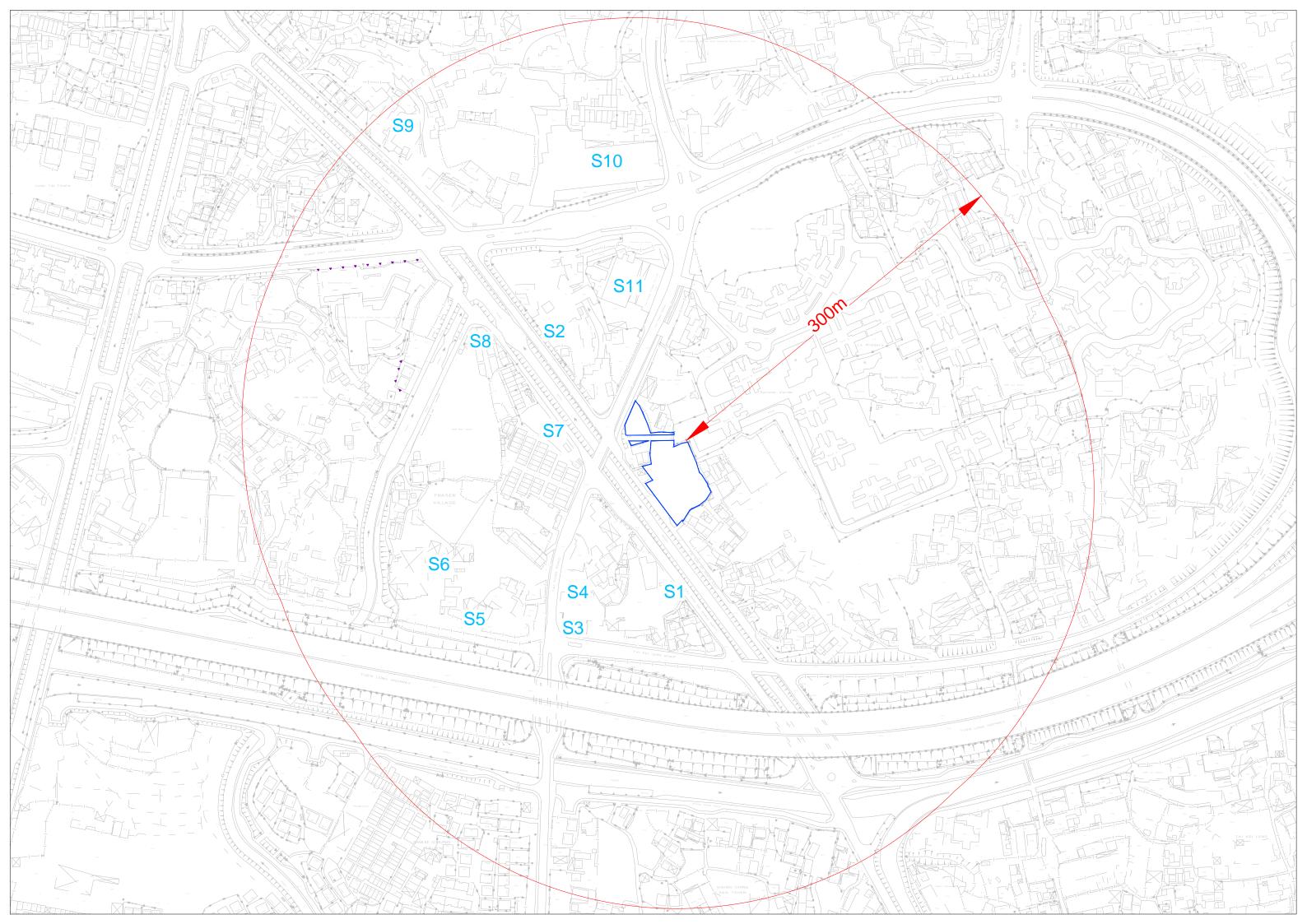
24/F



Proposed Minor Relaxation of Plot Ratio Restriction for Permitted Flat and Proposed Shop and Services Uses at Lots 4614 and 4615 RP in D.D. 116, Lots 1753 S.B SS.3 (Part), 1753 S.B RP (Part), 1756 S.S (Part), 1756 RP (Part), 1757, 1758 RP and 1760 RP in D.D. 120, and Adjoining Government Land, Tai Kei Leng, Yuen Long, New Territories

Appendix 2.1 Site Survey Checklist





Proposed Minor Relaxation of Plot Ratio Restriction for Permitted Flat and Proposed Shop and Services Uses at Lots 4614 and 4615 RP in D.D. 116, Lots 1753 S.B SS.3 (Part), 1753 S.B RP (Part), 1756 S.S (Part), 1756 RP (Part), 1757, 1758 RP and 1760 RP in D.D. 120, and Adjoining Government Land, Tai Kei Leng, Yuen Long, New Territories

Appendix 2.2 Transport Department's (TD) endorsement on Road Type of Adjacent Road of Subject Site



CKM ASIA LIMITED 陳錦敏亞洲有限公司



Traffic and Transportation Planning Consultants 交通及運輸策劃顧問

Our Ref: J7231/2

22 August 2023

Transport Department, NT Regional Office Traffic Engineering (NTW) Division Yuen Long 1 Section 7/F, Mongkok Government Offices, 30 Luen Wan Street, Mongkok, Kowloon.

Attn: Mr. IP Chi Wai, Louis (Engr /Yuen Long South)

(BY POST & Email: chiwaiip@td.gov.hk)

Dear Mr. IP,

Proposed Flat and Shop and Services Uses with Minor Relaxation of Plot Ratio Restriction at Lots 4614 and 4615RP in DD116, and Lots 1753sBRP (part), 1753sBss3 (part), 1756sA (part), 1756RP (part), 1757, 1758RP, 1760RP in DD120, and adjoining Government land, Tai Kei Leng, Yuen Long (TPB Application Nos. A/YL/303)

Road Type for Environmental Assessment

The Environmental Protection Department ("EPD") requested Transport Department to endorse the road type for Tai Shu Ha Road East adopted in the Environmental Assessment for the captioned.

We have checked the Annual Traffic Census ("ATC") published by Transport Department and unable to find the road type for Tai Shu Ha Road East. With reference to the Transport Planning and Design Manual, we are of the view that Tai Shu Ha Road East should be classified as feeder road because this road connect villages or more remote settlements to a Rural Road which is known as Tai Tong Road.

We would greatly appreciate it if your department could confirm agreement to the road type of Tai Shu Ha Road East adopted, i.e., feeder road.

Should you have any queries, please do not hesitate to contact our Mr. Willy LAI or the undersigned.

Thank you for your attention.

Yours sincerely,

CHIN Kim Meng Director cc: Client & Design Team (by e-mails) KIM\LKW

21st Floor, Methodist House, 36 Hennessy Road, Wanchai, Hong Kong 香港灣仔軒尼詩道36號循道衛理大廈21樓

By Fax and by Post 2528 6343



: (NNSZ2) in TD NR157/161/YLDD-120 本習檔案 Our Ref. 來函檔號 Your Ref. : J7231/2 雷 話 : 2399 2565 Tel. : 2381 3799 圖文傳真 Fax : chiwaiip@td.gov.hk 電 郵 Email

28 August 2023

CKM Asia Limited 21st Floor, Methodist House, 36 Hennessy Road, Wanchai, Hong Kong (Attn: Mr. CHIN Kim Meng)

Dear Mr. CHIN,

Proposed Flat and Shop and Services Uses with Minor Relaxation of Plot Ratio Restriction at Lots 4614 and 4615RP DD116, and Lots 1753sBRP (part), 1753sBss3(part), 1756sA (part), 1756RP(part), 1757, 1758RP, 1760RP in DD120, and adjoining Government land, Tai Kei Leng, Yuen Long (TPB Application Nos. A/YL/303)

Road Type for Environmental Assessment

We refer to your letter dated 22 August 2023 regarding the captioned. We have no comment on your proposed road type, i.e. the road section of Tai Shu Ha Road East abutting the Application Site as Feeder Road.

Yours faithfully,

(Louis IP) for Commissioner for Transport

新界分區辦事處 NT Regional Office 九龍聯運街三十號旺角政府合署七樓 7th Floor, Mong Kok Government Offices, 30 Luen Wan Street, Kowloon. 國文傳真 Fax No.: 2381 3799 (新界區) (NTRO) 網址 Web Site: http://www.td.gov.hk